

October (2020)



2019 PLANNING ANNUAL REPORT

Carroll County Department of Planning

This 2019 Planning Annual Report was submitted by the Carroll County Planning & Zoning Commission in accordance with the Md. LAND USE Code Ann. § 1-207 (Annual Report-In general) and § 1-208 (Annual Report-Measures and Indicators).

ACCESSIBILITY NOTICE: The Americans with Disabilities Act applies to the Carroll County Government and its programs, services, activities, and facilities. Anyone requiring an auxiliary aid or service for effective communication or who has a complaint should contact The Department of Citizen Services, 410.386.3600 or 1.888.302.8978 or MD Relay 7-1-1/1.800.735.2258 as soon as possible but no later than 72 hours before the scheduled event.

Cynthia L. Cheatwood, Chair Daniel E. Hoff, Vice Chair Richard J. Soisson Eugene A. Canale Jeffrey A. Wothers Janice R. Kirkner Michael D. Gosnell, Alternate Edward C. Rothstein, Ex-officio Lynda D. Eisenberg, Secretary



Planning & Zoning Commission Carroll County Government 225 North Center Street Westminster, Maryland 21157 410-386-5145 1-888-302-8978 MD Relay service 7-1-1/800-735-2258

2019 Planning Annual Report

October 20, 2020

The Carroll County Planning and Zoning hereby Certifies and Adopts the 2019 Planning Annual Report as it pertains to the County in accordance with the Land Use Article § 1-207 of the Annotated Code of Maryland.

lipsthia Chature

Cynthia L. Cheatwood, Chair Carroll County Planning and Zoning Commission

Lynda D. Eisenberg, Secretary Carroll County Planning and Zoning Commission

CARROLL COUNTY PLANNING & ZONING COMMISSION Planning a better future for Carroll County

Table of Contents

Amendments and Growth Related Changes in Development Patterns	2
New Plans Adopted and Plan Amendments Adopted	2
Water & Sewer	3
Subdivisions and Site Plans Approved	10
Municipal Site Plans Approved	12
Zoning Map Amendments	15
Zoning Text Amendments	19
Amendments to Priority Funding Area Boundaries	20
Sustainable Community	20
Schools	21
Roads	21
New Parks	23
Consistency of Development Changes	
Measures and Indicators	
Residential Units by PFA	
Residential Units by MGA/DGA	27
Non-Residential Units by PFA, MGA/DGA	
Preliminary Plan Approvals	
Recorded Lots	
Building Permits Issued	
U&O Certificates by Election District and Municipality	
U&O Certificates by PFA and DGA	
Net Density of New Development	
Development Capacity Analysis	
Locally Funded Agricultural Land Preservation	44
Agricultural Land Preservation	44
Non-Agricultural Land Preservation	46
Local Land Use Goal	47
State Land Use Goal	47
Local Land Use Goal	47

Appendices (Approval Letters)	
Hampstead	
Manchester	
Mount Airy	51
New Windsor	
Sykesville	53
Taneytown	
Union Bridge	
Westminster	

Acknowledgements

County Staff

Department of Planning: Lynda Eisenberg, Director Mary Lane, Planning Manager Cody Spaid, Annual Report Document & Data Coordination Clare Stewart Price Wagoner Hannah Weber Matthew Farace Kathleen Comber, GIS Technician

Department of Land & Resource Management: Laura Matyas, Bureau Chief, Development Review Sandra Baber, Annual Report Mapping & Data Coordination Michael Roberts, Annual Report Mapping & Data Coordination Patrick Varga

Department of the County Attorney: Terri Haines

Department of Engineering: Karen Monroe

Department of Recreation & Parks: Jeffrey Degitz, Director Will Brozy, Park Development Manager

Department of Technology Services: Scott Markle Sara Condon

Agricultural Land Preservation: Deb Bowers Jacqueline Brathuhn J.P. Smith

Municipal Staff

Town of Hampstead: Tammi Ledley, Zoning Administrator Jim Roark, Assistant Zoning Administrator

Town of Manchester: Michelle Wilder, Zoning Administrator

Town of Mount Airy: David Warrington, Town Administrator John Breeding, Community Planning Administrator

Town of New Windsor: Gary P. Dye, Town Manager

Town of Sykesville: Joe Cosentini, Town Manager Jana Antrobus, Executive Assistant Jared Schumacher, Circuit Rider

City of Taneytown: Jim Wieprecht, Director Planning and Zoning

Town of Union Bridge: Dawn Metcalf, Town Clerk Ned Cueman, Town Consultant

City of Westminster: Andrew Gray, Comprehensive Planner

Introduction

Among the many responsibilities of a planning commission is the preparation of an annual report that catalogs development and planning information for the previous calendar year. The annual report is required under the Land Use Article (§1-207 and §1-208) of the Annotated Code of Maryland.

Through a series of tables and maps, each annual report describes the type, location, and stage of development that occurred during the previous calendar year. The information reported includes changes that have occurred as a result of subdivision and development activity, as well as changes that may occur in the future due to revisions to comprehensive plans, zoning maps, codes, or state and federal regulations.

Based on the Land Use Article, development and other development-related activity are to be consistent with the adopted plans of the jurisdiction and should implement the state Planning Visions.

The annual report also contains a local land use goal and data on specific "measures and indicators." Measures and indicators include data on the amount, share, and density of growth inside and outside of Priority Funding Areas (PFAs). They are meant to provide a way of tracking progress towards meeting the state and local land use goals. More information on this new requirement can be found in the Measures and Indicators section of this annual report. The Carroll County Planning and Zoning Commission provides this report on behalf of the County, as well as the eight Municipalities.

The Municipalities provide the County with the planning and development-related data to be included in the report.

The Land Use Article requires the Planning Commission to "prepare, adopt, and file an annual report, on or before July 1 of each year for the previous calendar year, with the local legislative body."

The annual report is posted on the Carroll County Department of Comprehensive Planning website. Copies are also provided to the Maryland Department of Planning.



New Plans Adopted & Plan Amendments Adopted

The Carroll County Master Plan and Westminster Comprehensive Plan were both amended in 2019. In addition to this, the 2019 Water & Sewer Plan was adopted, as well as the 2019 Bicycle-Pedestrian Master Plan was approved.

2014 Carroll County Master Plan – 2019 Amendment

On December 12, 2019 the Board of County Commissioners hosted a Public Hearing for the 2019 Amendments to the 2014 Master Plan. These changes include:

- 1. General:
 - Boundaries of all maps adjusted as result of contraction of Designated Growth Area (DGA) boundary in 2018 Freedom Community Comprehensive Plan (FCCP)
 - Updated maps to reflect Municipal Growth Area (MGA) annexations/Master Plan updates in Hampstead, Manchester, Mount Airy, Taneytown, and Westminster
- 2. Chapter 7: Transportation
 - Updated Tables and Maps for Planned Roads and Improvements to reflect roads that have been removed from the plan, roads that have been completed, roads that have been partially completed, new roads added and roads that changed
 - Enhanced Transportation Recommendations
- 3. Chapter 13: Environmental Resources
 - Updated text to cite appropriate updated code references
 - Insertion of section on Solar Energy, including two new recommendations

4. Chapter 16: Land Use & Growth Management

- Update of text and table statistics because of contraction of DGA boundaries in the Freedom area
- Update text and tables because of removal of Very Low Density (VLD) designation
- Update Future Land Use map and added new section regarding Municipal Growth Areas (MGA), to clarify the policy regarding development in the MGAs.

5. Appendix B: Existing and Future Land Use Definitions

- Updated land use definitions to be consistent with the 2018 Freedom Community Comprehensive Plan
- 6. Appendix C: Generalized Future Land Use

• Added map that shows the Future Land Use in all areas of the County

2019 Water & Sewer Master Plan

On December 18, 2018, the Planning and Zoning Commission, along with the County's eight municipalities, certified consistency of the Triennial Update to the Carroll County Water and Sewer Master Plan, and forwarded it to the Board of County Commissioners for a public hearing on February 7, 2019.

The Board of County Commissioners Adopted this plan on February 21, 2019, and forwarded it on to the Maryland Department of the Environment. The plan was Approved by the Maryland Department of the Environment on July 22, 2019.

State law requires the Plan to be updated every three years. Updates have been made to maps, data, figures, and relevant supporting information. The Plan covers all areas of the County, including community water supply and sewerage systems, and planned service areas including maps of these areas

2019 Bicycle-Pedestrian Master Plan

The 2019 Bicycle Pedestrian Master Plan was approved by the Planning & Zoning Commission of Carroll County on November 19, 2019 (Resolution No. 2 - 19).

The Plan's Vision is:

"Carroll County is a diverse community made up of suburban centers, towns, rural areas, places of recreation and heritage destinations that are well connected in a safe and efficient manner to enable recreational choices and transportation options."

In order to achieve this vision, the Plan has 7 Goals, which are as follows:

Goal 1

Identify and assess existing bicycle and pedestrian facilities and networks.

Goal 2

Identify a hierarchy of key connections and destinations within Carroll County.

Goal 3

Support walkable and bikeable communities to achieve sustainability, livability, health and economic benefits, including tourism opportunities.

Goal 4

Place a greater emphasis on walking and bicycling in all planning and development processes.

<u>Goal 5</u>

Develop and construct bicycle and pedestrian facilities to effectively balance the needs of all transportation users to promote travel choices, ensuring that bicyclist and pedestrian needs are prioritized in appropriate locations and with safety in mind.

Goal 6

Leverage and utilize, to the greatest extent possible, state and federal funding for improvements to existing bicycle and pedestrian facilities as well as construction of new bicycle and pedestrian infrastructure in a way that will yield the greatest impact on the County as a whole.

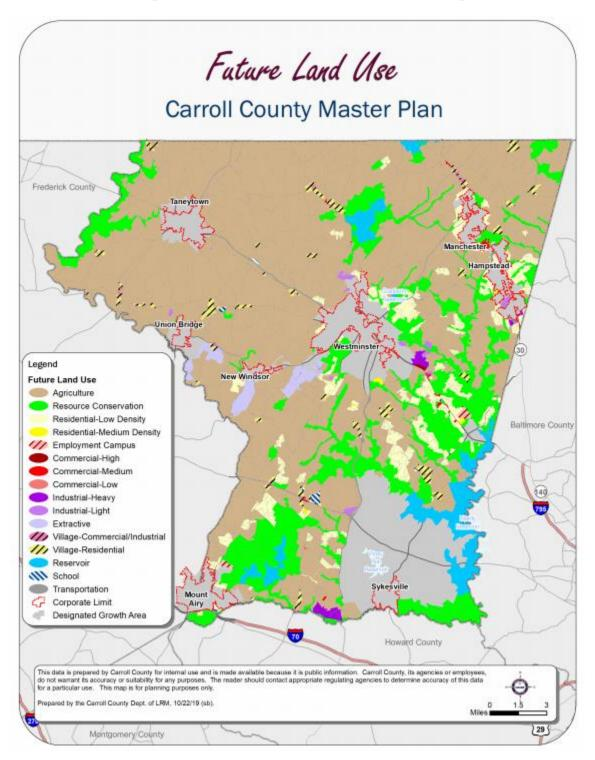
Goal 7

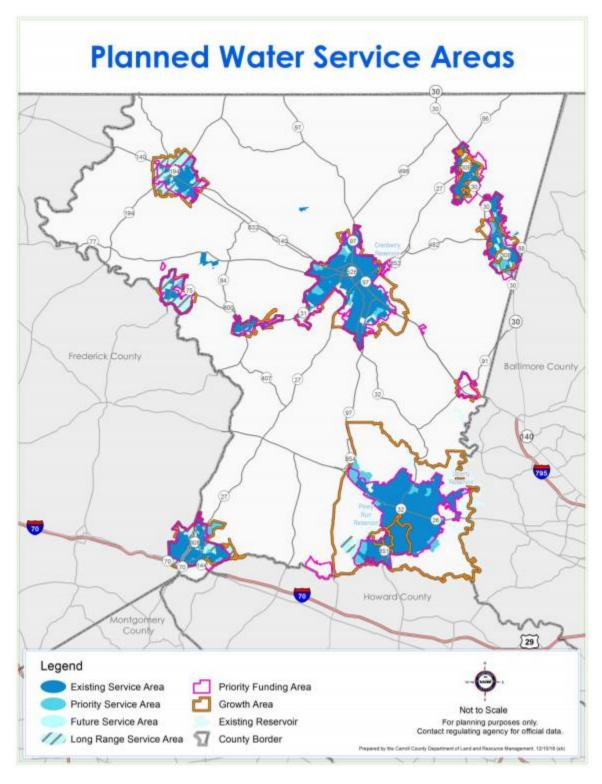
Work with local elected officials, government agencies, and the community to promote and emphasize bicycle and pedestrian safety training and outreach.

2009 Westminster Comprehensive Plan (Amendment)

(Resolution No. 19-02) On December 7, 2012, the City of Westminster administratively adopted a Growth Tier Map, pursuant to Title 1, Subtitle 5, of the Land Use Article of the Annotated Code of Maryland. The addition of the Growth Tier Map to the 2009 Comprehensive Plan was recommended by the Westminster Planning and Zoning Commission on December 14, 2017, as part of its Mid-Cycle Review in 2017. The amendment included this map in the Comprehensive Plan with new areas annexed into the City, since 2012, with the corresponding tiers applied to the new areas accordingly. In 2019, the Westminster Planning and Zoning Commission held an advertised public hearing on the proposed plan amendment. Comments were received from the Carroll County Planning Department and Maryland Department of Planning which were included in the record and approved by the Westminster Planning and Zoning Commission.

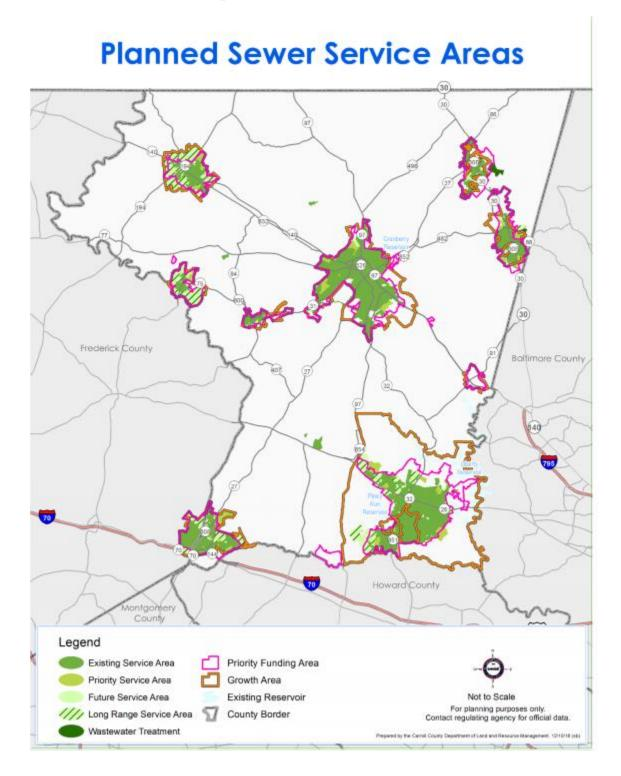
Map 1: Carroll County Future Land Use Map

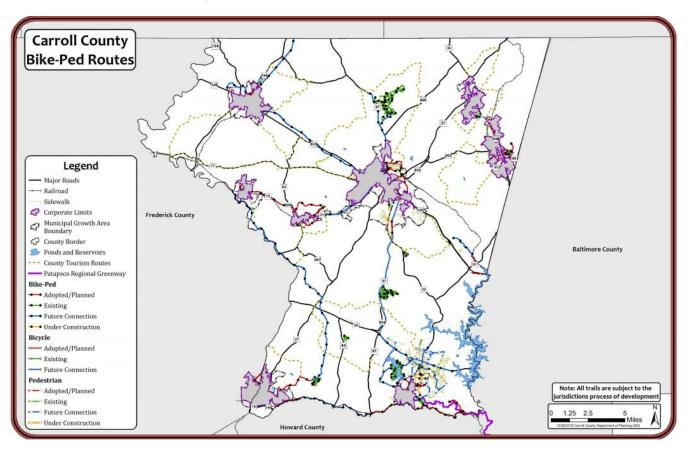




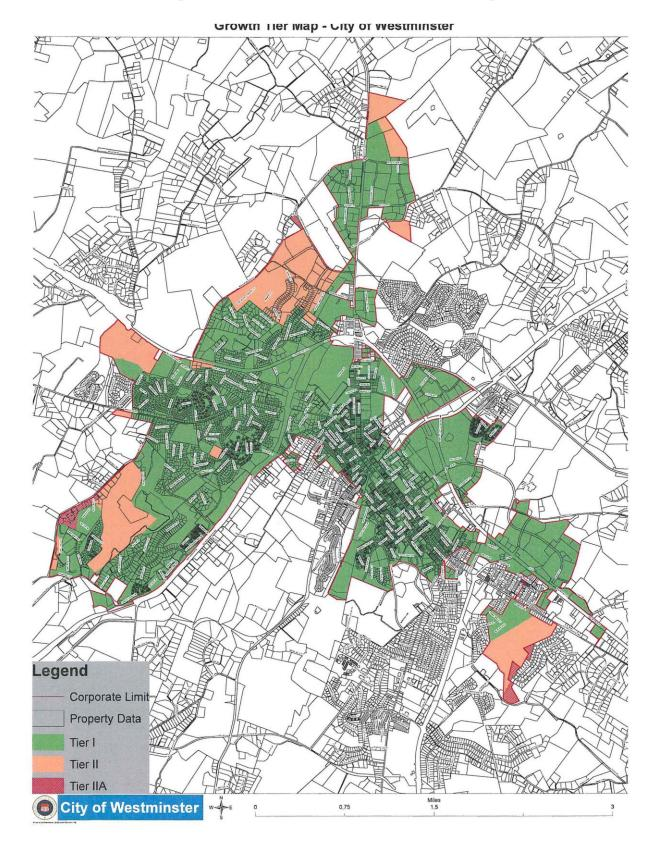
Map 2: 2019 Water Master Plan

Map 3: 2019 Sewer Master Plan





Map 4: 2019 Bicycle-Pedestrian Master Plan



Map 5: City of Westminster Growth Tier Map

Subdivisions and Site Plans Approved

County Subdivisions and Site Plans Approved

The following tables (Tables 1 and 2) list all new subdivisions and site plans in the County that received final approval during calendar year 2019. Map 6 on Page 14 shows the location of these subdivisions and site plans. During 2019, 34 plans were approved in the unincorporated parts of the County, involving a gross total of roughly 449 acres. The tables also include residential and commercial site plans and subdivisions that were amended, expanded, or resubdivided.

	Table 1 - County Residential Site Plans and Subdivisions 2019						
Location							
# (Map_6)	Name	Lots	Units	Acres	Zone	Election District	
1	Blue Ridge Horizon	1	1	6.38	Agriculture	10	
2	Runway Estates	1	1	19.5	Agriculture	10	
3	Panos Estates	1	1	2.4	R-10,000	4	
4	Childs Acres	1	1	1.98	Agriculture	1	
5	Hedchar Estates Resubdivision of Parcel B	4	4	17.13	Conservation	14	
6	Barnesville Manor, Future Lot 3, Amended	1	1	1.02	R-40,000	9	
7	Academy Acres, Section 2, Resubdivision of Parcel 2	1	1	11.37	Conservation	4	
8	Ruby Run, Resubdivision of Lot 4	1	1	14.96	Conservation	7	
9	Presidential Park	2	2	13.81	Agriculture/Conservation	14	
10	Sanner Estates Section 3	1	1	1.1	Agriculture	14	
11	Morgan Brook Farm	3	3	9.2	Agriculture	9	
12	Mineral Hill Property	14	14	9.27	R-20,000	5	
13	Garrett Dale	2	2	4.7	Agriculture/Conservation	9	
14	Hearl's Farm (formerly Condon Property)	5	5	9.2	Agriculture	9	
15	Rose Acres Resubdivision of Lot 1A	1	1	9.9	Conservation	9	
16	Heird Ridge & Amended Plat of Lot 1 of Buchman Ridge	5	5	12.3	Agriculture	8	
17	Emray Acres	1	1	3.03	Agriculture	9	
18	Dandelion Ridge	1	1	14.5	R-40,000	5	
	46 lots	s/46 unit:	s/ 161.75	acres			

	Table 2 - County Commercial & Industrial Site Plans and Subdivisions 2019						
Location # (Map 6)	Name	Туре	Acres	Zone	Election District		
	South Carroll Gateway Industrial Park, Lot						
19	5	Commercial	1.72	General Industrial	14		
20	Roy's Body Shop	Commercial	1.751	Industrial Restricted	14		
21	South Carroll High School Ground Mount Photovoltaic Facility	Industrial	6.4	Conservation/Agriculture	9 & 14		
22	Suffolk West, Resubdivision of Lot 5	Commercial	1.2765	Neighborhood Retail Business/R-40,000	4		
23	Carroll Hospital Center Access Drive	Commercial	6.48	R-20,000	7		
24	South Carroll Gateway Industrial Park Lot 2	Commercial	4.52	General Industrial	14		
25	Carroll Hospital Center Rehabilitative Services Building Expansion	Commercial	39.17	R-20,000	7		
26	Kabik Korner	Commercial	17.69	Agriculture	14		
27	South Carroll Gateway Industrial Park, Lot 6	Commercial	1.6527	General Industrial	14		
28	Target Community & Education Services, 2nd Amended	Commercial	4.924	R-20,000	7		
29	Deer Park Field	Commercial	40	Agriculture	4		
30	Westminster Veteran's Memorial Park	Commercial	32.697	R-20,000	7		
31	Carroll Hospital Center Nursing Facility	Commercial	39.17	R-20,000	7		
32	Mausoleum at Lake View Memorial Park, Amended	Commercial	78.98	Conservation	5		
33	M.G. Fulton Services	Commercial	1	Agriculture/R- 40,000/Conservation	14		
34	One-Forty Mini Storage	Commercial	4.975	General Business	4		
	2 2 Runney of Development Previou	82.41 acres					

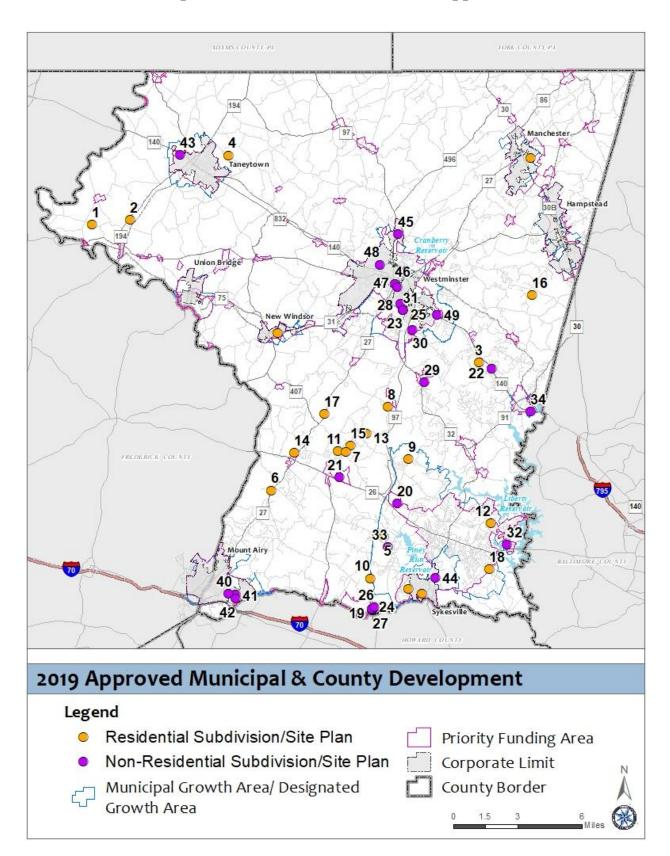
Municipal and Site Plans Approved

Municipal Subdivisions and Site Plans Approved

Tables 3 and 4 list all new subdivisions and site plans in the Municipalities that received final approval during the calendar year of 2019. The locations of these subdivisions and site plans are also shown on Map 6. During 2019, a total of 15 substantive plans were approved in the Municipalities, covering approximately 64 acres.

	Table 3 – Municipal Residential Site Plans and Subdivisions2019							
Location # (Map 6)	Name	Lots	Units	Acres	Zone	Municipality		
35	Riley's Garden	3	3	0.6695	R-7500	Manchester		
36	Snader's Summit Phase 1 Residential Subdivision	41	41	14.55	R-5	New Windsor		
37	Shannon Run Lot 59A and 86 (Resubdivision of 1 lot to 2 lots)	2	1	3.88	R-20,000	Sykesville		
38	Boulder Hill Estates Amendment to Lot 3 & Resubdivison of Lot 4	2	1	1.4457	R-20,000	Sykesville		
39	Stonegate – Section Three	38	38	16.6355	R-10,000/R-20,000	Westminster		
			86 lots/ 84	units / 37	.1807 acres			

Table 4 – Municipal Commercial & Industrial Site Plans and Subdivisions							
Location # (Map 6)	Name	Туре	2019 Acres	Zoning	Municipality		
40	4100 Twin Arch Road	Industrial	0.21	Industrial	Mount Airy		
41	Twin Arch Business Park, Section IV, Lot 19 – Service Masters Restoration by Cross	Industrial	1.4933	Industrial	Mount Airy		
42	Twin Arch Business Park, Section IV, Lot 12A – Altimate Electric LLC	Industrial	3.82	Industrial	Mount Airy		
43	Maryland Compassionate Care and Wellness	Industrial	9.82	Restricted Industrial	Taneytown		
44	Warfield Parcel D Building F	Configuration change to the parking lot	0.63	Planned Employment Center	Sykesville		
45	Westminster Technology Park Lot 5A	Industrial	9.529	P-I: Planned Industrial	Westminster		
46	City of Westminster Administration Offices	Mixed Use	0.8961	MUI: Mixed Use Infill and C-B: Central Business	Westminster		
47	Westminster Library Basement Improvements	Commercial	1.3057	C-B: Central Business	Westminster		
48	Shoppes at Meadow Creek Parcel C-7	Commercial	2.42922	NC: Neighborhood Commercial	Westminster		
49	Final Plat of K & G Properties, LLC	Commercial	5.2655	B: Business	Westminster		
	au of Development Review	25.5	57882 acres	S			



Map 6: Subdivisions and Site Plans Approved

Zoning Map Amendments

Zoning Map Amendments

Rezonings

County

On December 12, 2019, the Board of County Commissioners adopted **Ordinance 2019-08**, which comprehensively rezoned 1,351 properties. This rezoning was part of a larger Master Plan implementation effort to convert all commercial and industrial properties from the existing business and industrial districts to the five new zoning categories: C-1, C-2, C-3, I-1 and I-2. Table 5 summarizes these rezonings.

Taneytown

Ordinance 07 – 2018 – Zoning Map Correction of 2019 passed 01/14/2019: Corrected mapping error for properties proximate to Mill Ave which were shown as Downtown Business on the 2010 Comprehensive Plan / Land Use map but were omitted with the subsequent comprehensive zoning update. The map amendment also added properties on Stumptown Road and between Fringer Road and MD 194 that were annexed since the previous zoning map was adopted

Annexations

Hampstead

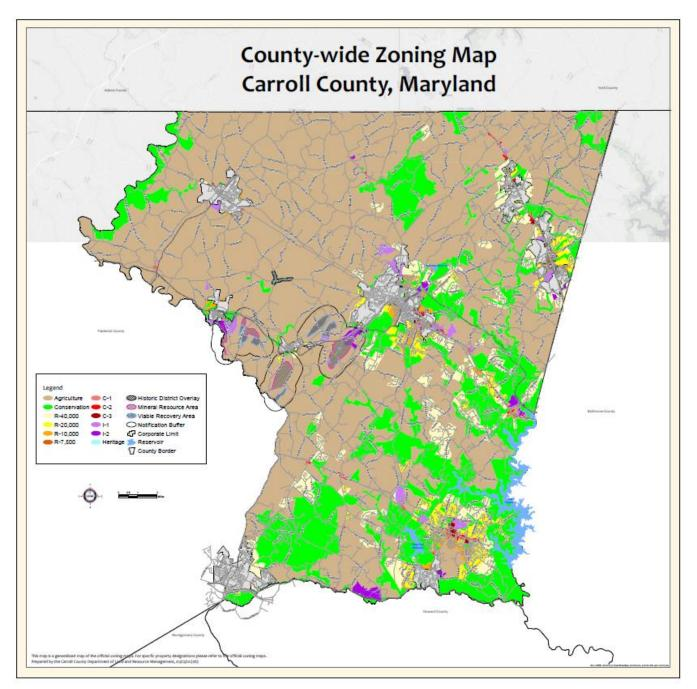
On December 10, 2019, Hampstead passed Annexation Resolution 42 to annex .4591 acres, zoned R-10,000. Table 6 details this annexation.

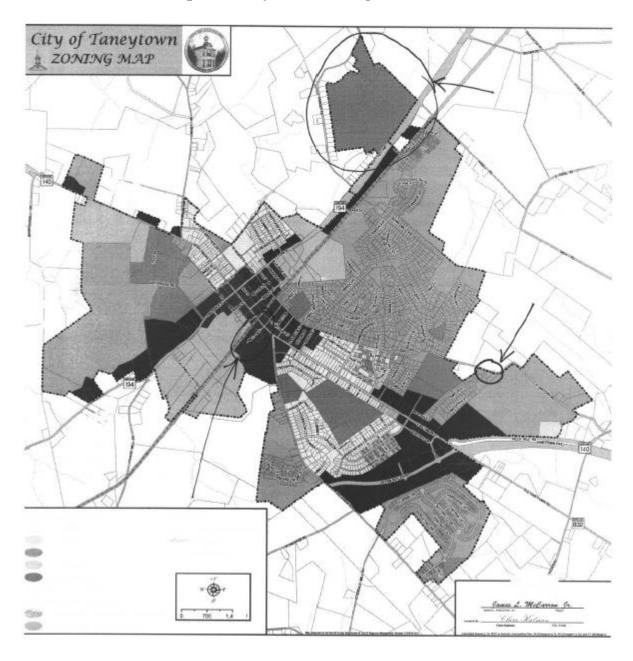
Table 5 – County Rezonings 2019					
Comprehensive Rezoning	# of Parcels				
C-1 Commercial Low	308				
C-2 Commercial Medium	602				
C-3 Commercial High	61				
I-1 Industrial Low	267				
I-2 Industrial High	113				
Source: Department of Planning					

Table 6 – Annexations						
2019						
Name Acreage Jurisdiction Effective Date						
Annexation Resolution 42 0.4591 Hampstead December 10,2019						
Source, Donastment of Planning						

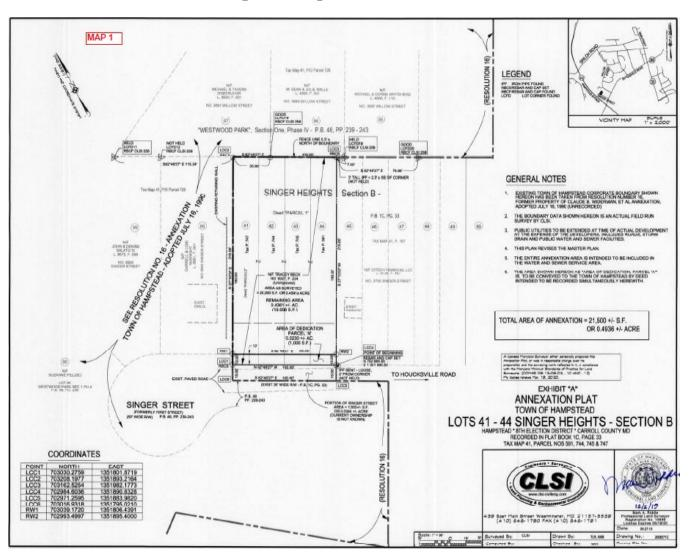
Source: Department of Planning

Map 7: County Rezonings





Map 8: Taneytown Zoning Amendment



Map 9: Hampstead Annexations

Zoning Text Amendments

Zoning Text Amendments That Resulted in Changes in Development Patterns

The following revisions to local County and Municipal ordinances substantively affected future development patterns within the County.

County:

Chapter 158, Ordinance No. 2019-06: On December 12, 2019, the Board of County Commissioners adopted Ordinance 2019-06, which eliminated the County's existing 2 business and 2 industrial zoning districts and replaced them with 3 new commercial, 2 new industrial, and a new employment campus zoning district. This text amendment was part of a larger Master Plan implementation effort to bring the Zoning Code into conformance with the 2014 Carroll County Master Plan and the 2018 Freedom Community Comprehensive Plan. Chapter 158 was repealed and replaced in its entirety, but only 39 sections were changed and 11 new sections added. This text amendment was necessary in order to comprehensively rezone the 1,351properties through Ordinance 2019-08.

Chapter 158, Ordinance No. 2019-01: Allowed breweries and micro-breweries in the Restricted Industrial (I-R) zoning district.

Municipality:

Hampstead – **Ordinance No. 533, 10-8-19:** – Added a new section to the Town Code, Section 135-19.1, establishing standards and procedures for small wireless facilities.

Union Bridge – Ordinance No. 315, 5-20-19: Provides for the regulation of breweries, microbreweries, wineries, microwineries, coffee roasting operations and uses accessory and incidental thereto.

Manchester – Ordinance No. 235, 1-8-19: To adopt such zoning map amendments or to readopt existing zoning designations as to constitute a comprehensive rezoning of the Town of Manchester in accordance with the recently adopted 2018 Manchester Comprehensive Plan pursuant to the Land Use Article of the Annotated Code of the State of Maryland.

Manchester – Ordinance No. 236, 2-12-19: R40,000 new criteria added.

Westminster – **Resolution No. 19-02, 1-28-19:** Amending the City's 2009 Comprehensive Plan to add a Growth Tier Map adopted admiratively on December 7, 2012 and including lands annexed since that time.

Westminster – Resolution No. 19-03, 1-28-19: Adopted by the Mayor and Common Council to approve procedural guidelines for detailed site plans for properties designated as Compatible Neighborhood Overlay Zones.

Westminster - Resolution 19-13-A, 5-20-19: A resolution regarding local zoning map amendment No. LMA 19-01, approving an application for the establishment of a compatible neighborhood overlay district upon certain property located in the city's "R-10,000" residential zone and adopting the accompanying written decision.

Westminster – **Resolution 19-15, 7-22-19:** A resolution regarding local zoning map amendment No. LMA 19-02, approving an application for the establishment of a compatible neighborhood overlay district upon certain property located in the city's "R-7,500" residential zone, known as 7 Schoolhouse Avenue, and adopting the accompanying written decision.

Westminster – Ordinance No. 901, 1-14-19: An ordinance amending Chapter 164, "Zoning", of the Westminster City Code, Article VII, "R-7,500 Residential Zone", § 164- 35, "uses permitted", to permit certain pregnancy and newborn care related uses under certain circumstances.

Westminster – Ordinance No. 903, 1-14-19: An ordinance amending Chapter 164, "Zoning", of the Westminster City Code, Article VIIIB, "D-B Downtown Business Zone", Section 164-45.9, "special exceptions", to permit firearms sales subject to certain conditions and to add Article XX, "special provisions," Section 164-155.3, "firearms sales in the D-B Downtown Business Zone."

Westminster – **Ordinance No. 907, 5-13-19:** An ordinance amending Chapter 164, "Zoning", of the Westminster City Code, Article I, "General Provisions", § 164-3, "Definitions and Word Usage", to amend the definition of "boarding (lodging) or rooming houses" and the definition of "dwelling"; amending Chapter 164, Article VI, R-10,000 residential zone", Section 164-30, "special exceptions", Article VIII, "B Business Zone", Section 164-41, "uses permitted," Article VIIIB, "D-B Downtown Business Zone", section 164-45.8, "uses permitted', Article IX, "C-B Central Business Zone", Section 164-47, "uses permitted", and Article XV, "Planned Regional Shopping Center Zone", Section 164-101, 'special exceptions", to delete rooming houses as a use permitted by right or by special exception in the respective zones; and amending Chapter 164, article XVIII "regulations application in all districts" to add Section 164-132.1, "Boarding (Lodging) And Rooming Houses", to prohibit boarding and rooming houses in all zones from and after January 1, 2026.

Westminster – Ordinance No. 910, 5-13-19: An ordinance amending Chapter 164, "Zoning", of the Code of the City of Westminster Article XIA, "N-C Neighborhood Commercial Zone", Section 164-64.2, "uses permitted", to add places of worship as permitted uses and to amend the chapter generally to substitute the phrase "places of worship" for terms specifically related to any individual religion.

Westminster – Emergency Ordinance No. 918, 12-9-19: An emergency ordinance amending Chapter 164, "Zoning", of the Code of the City of Westminster, Article V, "R-20,000 Residential Zone" and Article VI, "R-10,000 Residential Zone" to permit as of right single family dwellings lawfully existing in said zones on or before December 1, 2019, subject to the dimensional requirements set forth herein.

Amendments to Priority Funding Area Boundaries

Amendments to PFA Boundaries

There were no changes to PFA boundaries in Carroll County during 2019.

Sustainable Community

Sustainable Community Application

Carroll County announced on April 10, 2019 the Finksburg community received a Sustainable Community Designation from the State of Maryland Smart Growth Subcommittee. The Carroll County Department of Planning, in conjunction with the Finksburg Planning and Citizens Council, applied and was awarded the special designation

Schools

New Schools or Additions to Schools

There were no new schools or additions constructed in 2019.

Roads

New Roads or Substantial Changes in Roads or Other Transportation Facilities

Table 7 on Page 22 describes additions that occurred to the County's roadway network in 2019. The changes were primarily system maintenance and local in nature.

Table 7 – New Roadway Construction2019						
County Road Name	From	То	Type of Change			
Alton Court	Bennett Road	Cul-de-sac	New Construction			
Oden Way	Alton Court	434' ahead	Road Extension			
Winters Church Road	4540' from MD 75	Hawks Hill Road	Gravel to Paved			
Jasontown Road	1.20 mi. from	Springdale Road	Gravel to Paved			
	Uniontown Road					
Old Kump Station Road	Kump Station Road	Kump Station Road	Gravel to Paved			
Meadow Branch Road	MD 140	Westminster City	Transferred to City of			
		Line	Westminster			
Municipal Road Name	From	То	Type of Change			
New Windsor						
Town View Circle	MD #31	Limit Phase 1	New Construction			
		Snader's Summit				
Westminster						
Buckshot Road	Meadowbranch Road	End	New Construction			
(Recorded as						
Meadowbranch Road)						
Kriders Church Road	Meadowbranch Road	Kriders Church Road	New Construction			
Source: Bureau of Engineering	Marris in all the	•				

Source: Bureau of Engineering, Municipalities

APFO Restrictions

Developments that were modified due to APFO Restrictions

On February 11, 2019, the Mayor and Common Council of Westminster passed and approved Resolution No. 19-05, amending the adopted Water and Wastewater Allocations Policy for 2018-2024 to encourage the development of multi-family residential uses in the City by increasing the allocations available for that purpose by 12,225 GPD to accommodate the projects currently known as Conifer and the Willows and to make certain minor text clarifications to address the day-to-day processing of applications.

On August 12, 2019, the Mayor and Common Council of Westminster passed and approved Resolution No. 19-16, amending the adopted Water and Sewer Allocations Policy for 2018-2024 further to create separate categories for commercial and industrial uses inside and outside the City, to create separate category for food and beveragerelated uses for inside the City only, and to allow long-term queuing of the annual, single-residential-unit allocations.

On November 11, 2019, the Mayor and Common Council of Westminster passed and approved Resolution No. 19-18, amending the adopted Water and Sewer Allocations Policy for 2018-2024 by creating a provision to allow property owners that possess an assigned, tentative water and/or sewer allocation to utilize said allocation at a temporary location, subject to certain conditions.

Parks

New Parks/Park Changes

County:

No new parks were added in 2019.

Municipality:

No new municipal parks were added in 2019.

Consistency of Development Changes

Pursuant to § 1-208 of the Land Use Article of the Annotated Code of Maryland, the annual report shall state whether changes in development patterns during the preceding calendar year were or were not consistent with: each other; the recommendations of the last annual report; the adopted plans of the local jurisdiction; the adopted plans of all adjoining local jurisdictions; and the adopted plans of state and local jurisdictions having responsibility for financing or constructing public improvements necessary to implement the local jurisdiction's plan.

During **2019**, all changes in development patterns, ordinances, and regulations were found to be consistent with the adopted plans of Carroll County, the Municipalities as well as those of the state and all adjoining local jurisdictions. These changes furthered the Twelve Visions established in § 1-201 of the Land Use Article of the Annotated Code of Maryland.



The Reserve at New Windsor

Measures & Indicators

In 2009, the State of Maryland enacted the "Smart, Green, and Growing - Annual Report -Smart Growth Goals, Measures, and Indicators and Implementation of Planning Visions" legislation (SB 276/HB 295).

The legislation was based upon the contention that the State's 12 planning visions will not be realized unless local jurisdictions begin to set goals for incremental progress toward achieving them. The legislation established a statewide land use goal "to increase the current percentage of growth located within the priority funding areas and to decrease the percentage of growth located outside the priority funding areas." Local jurisdictions are now required to develop a percentage goal toward achieving the statewide goal. Progress toward achieving the local land use goal is to be described in an annual report that also tracks changes in development patterns and policies and reports on five smart growth measures and indicators.

The Planning Annual Reports have been required to include the measures and indicators since July 1, 2010.

In order to satisfy the requirements in the legislation, in addition to the existing requirements, the annual report examines and reports on the following measures and indicators:

- Amount and share of growth that is being located inside and outside the Priority Funding Area (PFA)
- Net density of growth that is being located inside and outside the PFA;
- Creation of new lots and the issuance of residential and commercial building permits inside and outside the PFA;
- Development capacity analysis, updated once every 3 years, or when there is a significant zoning or land use change;
- Number of acres preserved using local agricultural land preservation funding;
- Information on achieving the statewide goals, including:
 - The local land use goal;
 - The time frame for achieving the local goal;
 - The resources necessary for infrastructure inside the PFA and land preservation outside the PFA; and
 - Any incremental progress made towards achieving the local goal.

The reported data are provided here for PFAs, Municipal Growth Areas (MGAs), and Designated Growth Areas (DGAs), which are applicable to Freedom and Finksburg. Historically, the County has not tracked population growth by PFA. Since January 1988, the County has been tracking Use and Occupancy Certificates (U&Os) as they relate to the County's eight MGAs and two DGAs. Population and households have been estimated on a monthly basis by adding U&O data to the most recently available Census data. These estimates are generated for election districts, MGAs / DGAs, and Municipalities.

Residential: Dwelling Units by Priority Funding Area (PFA)

To measure the amount and share of residential development that occurred inside and outside of PFAs, the number of new dwelling units added (i.e., Use & Occupancy Certificates issued) in 2019 was identified and compared to the number of dwelling units that existed as of December 31, 2018. Table 8 shows the dwelling units added within each PFA in 2019, as well as the cumulative total at the end of 2019. Table 9 shows the cumulative number of dwelling units for all areas both inside and outside PFAs. Map 13 on Page 37 illustrates the location of new residential growth (i.e. purple dots for residential U&O) relative to PFA boundaries.

Table 8 – Dwelling Units by Priority Funding Areas 2019								
Priority Funding Area	PFA Totals as of 12/31/18	2019 Units Only	PFA Totals as of 12/31/19	% of PFA Totals				
Finksburg	139	0	139	0.4				
Freedom								
(Sykesville Excluded)	8,705	53	8,758	24.0				
Sykesville	1,638	25	1,663	4.6				
Hampstead	2,995	8	3,003	8.2				
Manchester	2,107	5	2,112	5.8				
Mount Airy (CC & FC)	3,473	5	3,478	9.5				
New Windsor	678	26	704	1.9				
Taneytown	2,743	59	2,802	7.7				
Union Bridge	495	0	495	1.4				
Westminster	11,103	54	11,157	30.6				
Rural Villages	2,082	2	2,084	5.7				
Total	36,158	358	36,516	100.0				

5-Year Trend				
	New			
Year	Units %			
1 cai	Inside			
	PFA			
2015	60.2			
2016	50.5			
2017	51.4			
2018	54.3			
2019	65.6			

Source: Department of Planning, Department of Technology Services

Table 9 – Dwelling Units Inside vs. Outside PFAs 2019								
County Total as of% of County Total inCounty 2019% of 2019% of County Total as ofArea12/31/182018Units OnlyUnits12/31/192019								
Total Inside PFAs	36,158	54.3	235	65.6	36,393	55.3		
Total Outside PFAs 29,241 45.7 123 34.4 29,364 44.7								
Total	65,399	100.0	358	100.0	65,757	100.0		

Source: Department of Planning, Department of Technology Services

Residential Units by MGA & DGA

Residential: Dwelling Units by Municipal Growth Area (MGA) & Designated Growth Area (DGA)

For decades, Carroll County and its Municipalities have defined areas designated for annexation and future growth, beyond current Municipal limits. The term MGA is now applicable to Hampstead, Manchester, Mount Airy, New Windsor, Sykesville, Taneytown, Union Bridge, and Westminster. DGA is applicable to Freedom and Finksburg. These geographic areas are a very important part of how jurisdictions in Carroll County plan for future growth, development, and facilities. Table 10 shows the dwelling units added (i.e., Use & Occupancy Certificates issued) within each MGA / DGA in 2019, as well as the cumulative total at the end of 2019. Table 11 shows the cumulative number of dwelling units for all areas both inside and outside the MGAs / DGAs. Map 13 on Page 37 illustrates the location of new residential growth relative to MGA / DGA boundaries.

		Table 10 – Dwelling Units by Municipal Growth Areas / Designated Growth Areas 2019								
5-Year Trend New Units Year % Inside		MGA/DGA	DGA Totals as of 12/31/18	2019 Units Only	DGA Totals as of 12/31/19	% of DGA Totals				
2015	DGA	Finksburg	138	0	138	0.4				
2015 2016	72.5 61.4	Freedom (Sykesville Excluded)	11,185	87	11,272	30.6				
2017	58.4	Sykesville	1,638	0	1,638	4.4				
2018	56.0	Hampstead	2,863	8	2,871	7.8				
2019	68.9	Manchester	1,932	5	1,937	5.3				
		Mount Airy (CC & FC)	3,476	5	3,481	9.4				
		New Windsor	723	27	750	2.0				
		Taneytown	2,814	60	2,874	7.8				
		Union Bridge	511	0	511	1.4				
		Westminster	11,368	55	11,423	31.0				
		Total	36,648	247	36,895	100.0				

Source: Department of Planning, Department of Technology Services

Table 11 – Dwelling Units Inside vs. Outside MGAs / DGAs 2019								
County Total County % of County County Total % of County					% of County Total in 2019			
Total Inside MGAs / DGAs	36,648	56.1	247	68.9	36,895	56.2		
Total Outside MGAs / DGAs	28,693	43.9	111	31.1	28,804	43.8		
Total	65,341	100.0	293	100.0	65,341	100.0		

Source: Department of Planning, Department of Technology Services

Non-Residential: Office, Retail, Industrial, and Institutional Uses by PFA & MGA / DGA

To measure the amount and share of non-residential development that occurred inside and outside of PFAs and MGAs / DGAs, non-residential Use & Occupancy (U&O) certificates issued in 2019 were used to identify where new non-residential development occurred in 2019. Table 12 shows the number of units added within each PFA and MGA / DGA. The number of non-residential units added countywide (inside and outside the PFAs and MGAs / DGAs) is shown on Table 13. Map 13 on Page 37 indicates the location of the new residential (orange dots) and non-residential uses (purple dots) added in 2019.

Table 12 – Non-Residential Units By Priority Funding Areas and Municipal Growth Areas / Designated Growth Areas 2019							
	PF	'A	MGA / DGA				
Priority Funding Area	2019 Units	% of PFA Totals	2019 Units	% of PFA Totals			
Finksburg	0	0.0	0	0.0			
Freedom (Sykesville Excluded)	3	15.8	3	15.8			
Sykesville (Town)	0	0.0	0	0.0			
Hampstead	1	5.3	1	5.3			
Manchester	2	10.5	2	10.5			
Mount Airy (CC & FC)	2	10.5	2	10.5			
New Windsor	0	0.0	1	5.3			
Taneytown	0	0.0	0	0.0			
Union Bridge	0	0.0	2	10.5			
Westminster	8	42.1	8	42.1			
Rural Villages	3	15.8	0	0.0			
Total	19	100.0	19	100.0			

Source: Department of Planning, Department of Technology Services

Table 13 – Non-Residential Units Inside vs. Outside PFAs & MGAs / DGAs 2019								
PFA MGA / DGA								
Area	2019 Units	% of 2019 Units	2019 Units	% of 2019 Units				
Total Inside	19	51.4	19	51.4				
Total Outside	18	48.6	18	48.6				
Total	37	100.0	37	100.0				

Source: Department of Planning, Department of Technology Services

Preliminary Plan Approvals

Residential Preliminary Plans Approved

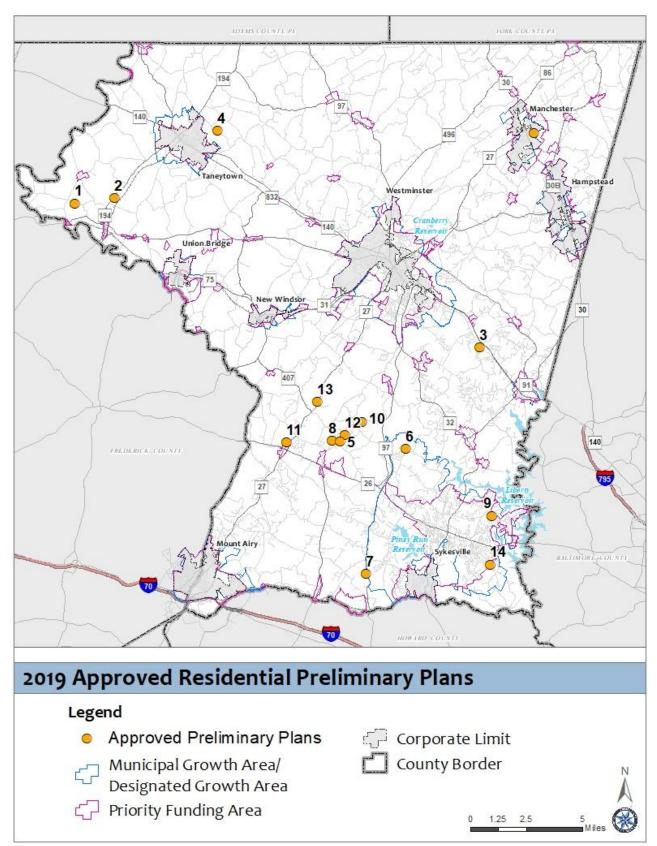
The number of residential preliminary plans approved in the unincorporated areas of Carroll County in 2019 is shown in Table 14. The Municipal approvals are shown in Table 15. Map 10 shows the locations of the approved residential preliminary plans listed in the tables in relationship to the PFAs and MGAs / DGAs. Approval of a preliminary plan does not necessarily mean that the subsequent steps in the development process will immediately follow. Some plans do not proceed forward.

Table 14 – Carroll County (Unincorporated) Preliminary Plans Approved2019							
Location # (Map 10)	Project Name	New Lots	Acreage of Subdivision	Zoning	PFA	MGA/ DGA	
1	Blue Ridge Horizon	1	6.38	Agriculture	Х	Х	
2	Runway Estates	1	19.5	Agriculture	Х	X	
3	Panos Estates	1	2.4	R-10,000	Х	X	
4	Childs Acres	1	1.98	Agriculture	Х	Х	
5	Academy Acres, Section 2, Resubdivision of Parcel 2	1	11.37	Conservation	Х	X	
6	Presidential Park	2	13.81	Agriculture/ Conservation	Freedom	Х	
7	Sanner Estates Section 3	1	1.1	Agriculture	Х	Х	
8	Morgan Brook Farm	3	48.89	Agriculture	Х	X	
9	Mineral Hill Property	14	9.27	R-20,000	Freedom	Freedom	
10	Garrett Dale	2	4.7	Agriculture/ Conservation	Х	X	
11	Hearl's Farm (formerly Condon Property)	5	9.2	Agriculture	Х	X	
12	Rose Acres Resubdivision of Lot 1A	1	9.9	Conservation	Х	X	
13	Emray Acres	1	3.03	Agriculture	Х	Х	
14	Dandelion Ridge	1	14.5	R-40,000	Х	Freedom	
Total		35	156.03				

Source: Bureau of Development Review

Table 15 – Municipal (Incorporated) Preliminary Plans Approved2019							
Location # (Map 10)	Project Name	New Lots	Acreage of Subdivision	Zoning	PFA	MGA/ DGA	
15	Riley's Garden	3	0.6695	R-7500	Manchester	Manchester	
Total		3	0.6695				

Source: Bureau of Development Review, Municipalities





Recorded Lots

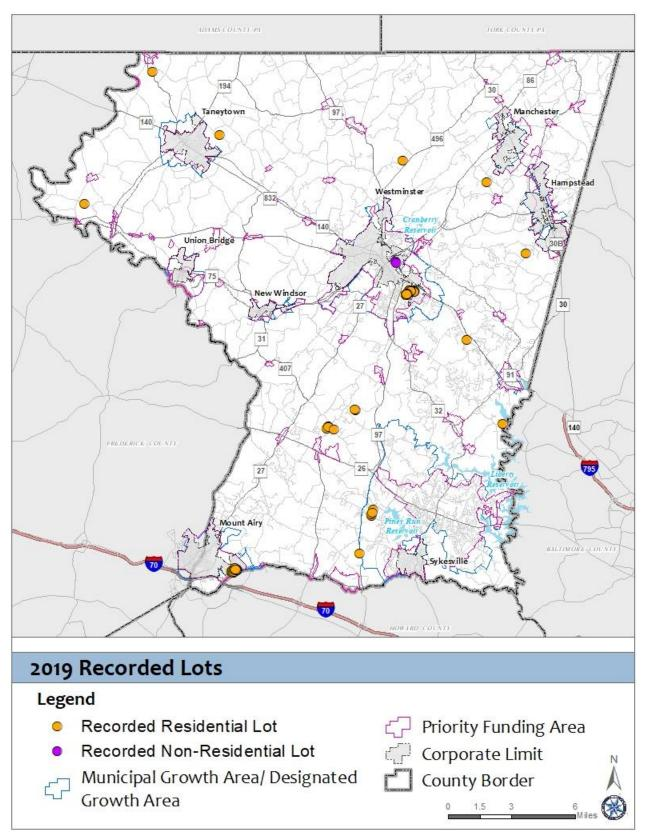
The number of residential lots recorded in 2019 is shown by PFA and by MGA / DGA in Table 16. Commercial and industrial lots are shown in Table 17. The locations of the recorded lots in these tables in relationship to the PFAs and MGAs / DGAs are shown on Map 11.

Table 16 – Number of Residential Recorded Lots by Priority Funding Areas & Municipal Growth Areas / Designated Growth Areas 2019								
AreaTotalTotal New Lots Created% In / % Out								
Inside PFA	111	85.4						
Outside PFA	19	14.6						
Total	130	100.0						
Inside MGA/DGA	115	88.5						
Outside MGA/DGA	15	11.5						
Total	130	100.0						

Source: Bureau of Development Review

Table 17 – Number of Commercial/Industrial Recorded Lots by Priority Funding Areas & Municipal Growth Areas / Designated Growth Areas 2019									
AreaTotalTotal New Lots Created% In / % Out									
Inside PFA	2	100.0							
Outside PFA	0	00.0							
Total	2	100.0							
Inside MGA/DGA	2	100.0							
Outside MGA/DGA	0	00.0							
Total	2	100.0							

Source: Bureau of Development Review



Map 11: Recorded Lots

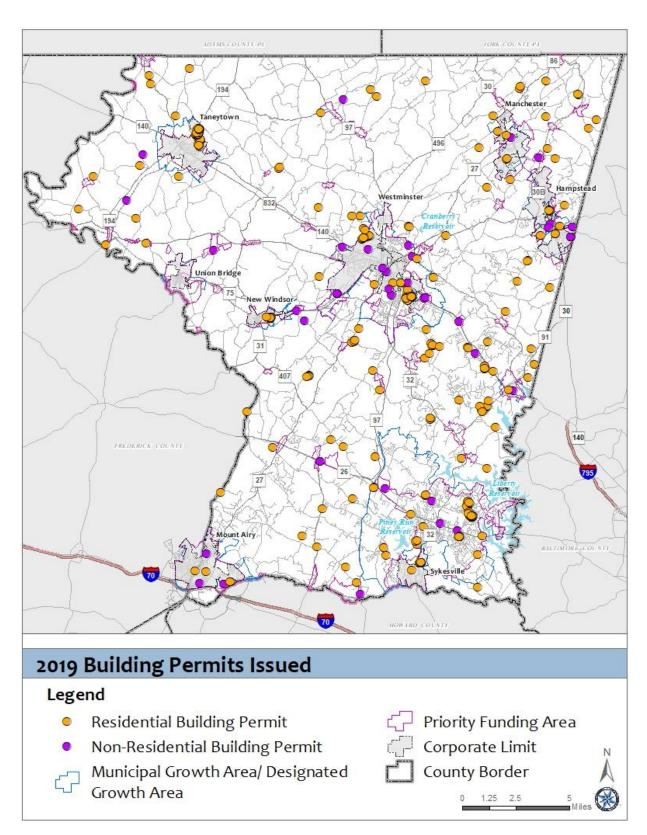
Building Permits Issued

Building Permits Issued

The total number of building permits issued for new construction in 2019 was 430, as shown in Table 18. This includes permits issued within the Municipalities. Map 12 shows the locations of the building permits in this table in relationship to the PFAs and MGAs / DGAs.

Table 18 – Building Permits Issued by Priority Funding Areas & Municipal Growth Areas / Designated Growth Areas 2019								
AreaTotalMareaYour								
Residential Inside PFA	266	61.8						
Residential Outside PFA	111	25.8						
Non-Residential Inside PFA	32	7.4						
Non-Residential Outside PFA	21	4.8						
Total	430	100.0						
Residential Inside MGA/DGA	271	63.0						
Residential Outside MGA/DGA	106	24.6						
Non-Residential Inside MGA/DGA	31	7.2						
Non-Residential Outside MGA/DGA	22	5.1						
Total	430	100.0						

Source: Department of Technology Services



Map 12: Building Permits Issued

U&O Certificates by Election District & Municipality

New Use & Occupancy (U&O) Certificates Issued

Table 19 shows new Use & Occupancy Certificates issued by category in Carroll County during 2019. Certificates were broken down by apartment (multi-family), residential (single-family), residential improvement, commercial and industrial and industrial improvement, and farm. The farm category generally refers to buildings constructed that are associated with the function of an agricultural operation (i.e. a greenhouse, silo, barn, or shed). The residential improvement category pertains to the modification of residential properties, such as the addition of a deck or the construction of a sunroom. The commercial and industrial improvement category refers to renovations or change of use within an existing site.

	Table 19 – Carroll County New U&Os2019								
Election District / Municipality	Apartment	Residential	Residential Improvement	Commercial & Industrial	Commercial & Industrial Improvement	Farm			
ED 1	0	5	15	1	2	1			
Taneytown	0	59	53	0	4	0			
ED 2	0	4	35	1	0	1			
ED 3	0	4	56	0	1	2			
ED 4	0	37	167	5	13	1			
ED 5 0		56	194	2	27	0			
Sykesville 0		25	55	0	3	0			
ED 6	0	14	61	0	4	2			
Manchester	0	5	47	2	4	0			
ED 7	0	19	180	2	29	2			
Westminster	1	53	108	1	68	0			
ED 8	0	12	55	1	5	1			
Hampstead	0	6	37	0	10	0			
ED 9	0	7	58	1	3	1			
ED 10	0	3	12	0	1	2			
ED 11	0	4	11	6	8	2			
New Windsor	0	26	24	0	3	0			
ED 12	0	0	5	2	2	0			
Union Bridge	0	0	7	0	4	0			
ED 13	0	3	55	0	1	0			
Mount Airy*	0	5	36	2	27	0			
ED 14	0	11	122	1	7	1			
Total	1	358	1409	27	226	16			

Source: Department of Technology Services

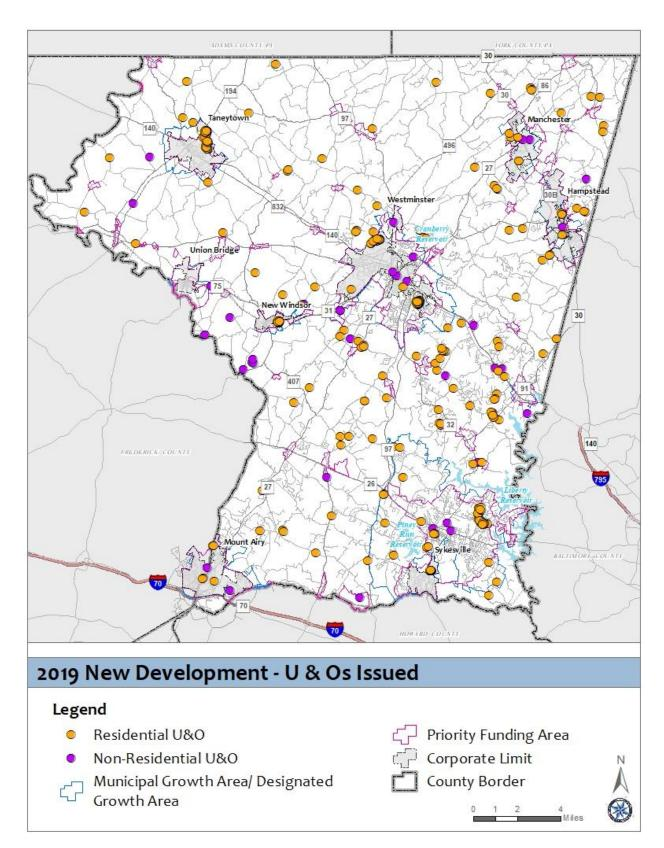
*includes Carroll County and Frederick County

New Use & Occupancy (U&O) Certificates Issued

The total number of residential and non-residential U&Os issued within the PFA's and MGA / DGA's for new construction in 2019 was 395. This includes U&Os issued within the Municipalities. Table 20 presents the total residential and non-residential U&Os issued, and provides the percentage of each that occurred inside and outside the PFAs and the MGAs / DGAs. The locations of the U&Os issued in relationship to the PFAs and MGAs / DGAs can be seen on Map 13 on Page 37.

Table 20 – New Use & Occupancy Certificates Issued by Priority Funding Areas & Municipal Growth Areas / Designated Growth Areas 2019								
Area Totals Totals								
Residential Inside PFA	235	59.5						
Residential Outside PFA	123	31.1						
Non-Residential Inside PFA	17	4.3						
Non-Residential Outside PFA	20	5.1						
Total	395	100.0						
Residential Inside MGA / DGA	247	62.5						
Residential Outside MGA / DGA	111	28.1						
Non-Residential Inside MGA / DGA	19	4.8						
Non-Residential Outside MGA / DGA	18	4.6						
Total	395	100.0						

Source: Department of Technology Services

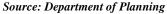


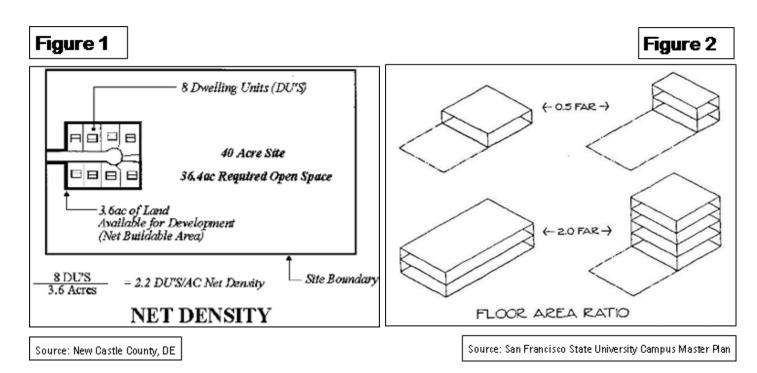
Map 13: New U&O's Issued

Net Residential Density & Floor Area Ratio (FAR)

Net Density of residential development (dwelling units/acre) was calculated based on the average lot size for the new lots created on residential parcels. Non-residential net density was determined using the Floor Area Ratio (FAR) of non-residential parcels approved in 2019. Floor area ratio was derived from comparing the acreage of a site with the square footage of building space. Table 21 provides the number of dwelling units/acre and FAR inside and outside PFAs, as well as inside and outside MGAs / DGAs. Resubdivisions of parcels or lots and redevelopment sites that are not substantive in nature are not included in the net density numbers, only new construction. Figures 1 and 2 illustrate how these calculations were made. Only new development on raw land was considered for these calculations. Additions, amended plans, and upgrades were not included.

Table 21 – Net Density of New Growth By Priority Funding Areas & Municipal Growth Areas/ Designated Growth Areas 2019					
Area	Non-Residential (Floor Area Ratio)				
Inside PFA	0.22	0.168			
Outside PFA	4.54	1.56			
Inside MGA / DGA	0.22	0.168			
Outside MGA / DGA	4.54	1.56			





Development Capacity Analysis

Buildable Land Inventory (Residential Development Capacity)

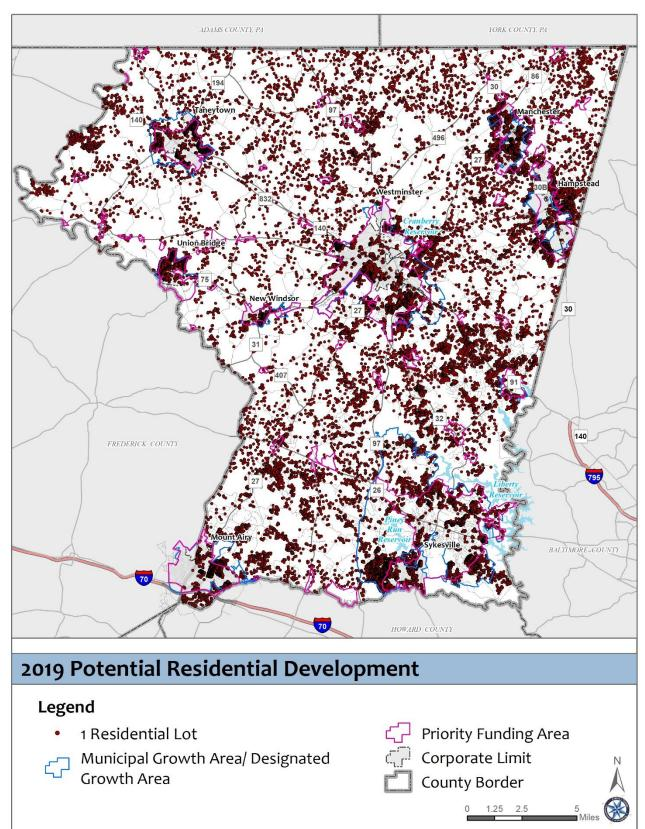
Carroll County estimated future residential development potential by conducting an inventory of buildable parcels. Every parcel, both in municipalities and unincorporated areas, that was zoned for residential, agricultural, or conservation uses was examined, and its development potential calculated. Development potential included houses that could be built on unimproved lots, as well as on new lots that could be created from parcels through subdivision. Various factors influenced the lot yield, including easements, ownership, and certain environmental features. Future household estimates were based on the number of potential lots generated from the Buildable Land Inventory calculations. Originally created in 2005, the inventory is updated annually. (Methodology is defined in the *Carroll County Buildable Land Inventory Report*.) Map 14 indicates the location of potential residential lots. However, this estimate could be high because of the limitation of developing on septic systems as part of the Sustainability Growth and Agricultural Preservation Act of 2012, commonly referred to as the Septic Tiers law (SB236). This act limits the number of lots created after 2012 to seven (7) maximum lots on septic.

Potential residential development (lots) is based on current zoning only for the 2019 Annual Report. This is a change from previous methodology which used the 2000 Carroll County Master Plan land use designation and the most recently adopted comprehensive plans for each jurisdiction to create a hybrid land use / zoning tabulation. Once new zoning categories are implemented, in accordance with the new future land use designations of the 2014 Carroll County Master Plan, the hybrid approach will be used once again.

Table 22 – Potential Residential Lots By Priority Funding Areas and Municipal Growth Areas / Designated Growth Areas								
2019								
	PFA		MGA / L	OGA				
	Potential Lots as of 12/31/19	% of PFA Total	Potential Lots as of 12/31/19	% of PFA Total				
Finksburg	111	1.1%	116	1.0%				
Freedom								
(Sykesville Excluded)	18,848	17.7%	3,030	25.1%				
Sykesville	349	3.3%	506	4.2%				
Hampstead	718	6.9%	649	5.4%				
Manchester	903	8.6%	834	6.9%				
Mount Airy (CC only)	709	6.8%	697	5.8%				
New Windsor	269	2.6%	336	2.8%				
Taneytown	1,523	14.6%	1,599	13.2%				
Union Bridge	1,449	13.9%	1,480	12.3%				
Westminster	2,394	22.9%	2,822	23.4%				
Rural Villages	189	1.8%	-	-				
Total	10,462	100.0%	12,069	100.0%				

Source: Department of Land and Resource Management

As seen in Table 22, an additional *10,462* lots could potentially be developed within all of the PFAs combined. An additional *14,764* lots could potentially be developed outside of PFAs seen in Table 23.



Map 14: Buildable Land Inventory (Residential)

When the numbers for existing residential and potential lots are combined, the *distribution of lots at "build-out"* can be estimated. The **35,579** existing residential lots in the PFAs combined with the **10,462** potential developable residential lots in the PFAs would yield **46,041** lots in the PFAs at build out. Outside of the PFAs, the **29,309** existing residential lots would combine with the **14,764** potential developable residential lots to create **44,073** residential lots outside of the PFAs at build-out. This represents a total of **90,114** residential lots, **41.1** percent of which would be inside the PFAs and **48.9** percent of which would be outside. These figures are presented in Tables 23 and 24 and shown on Map 14 on Page 40.

Similarly, the *35,995* existing residential lots in the MGAs / DGAs combined with the *12,069* potential developable residential lots in the MGAs / DGAs would yield *48,064* lots at build-out. Outside of the MGAs / DGAs, the *28,893* existing residential lots would combine with the *13,157* potential developable residential lots to create *42,050* residential lots outside of the DGAs at build-out. This also represents a total of *90,114* residential lots, *53.3* percent of which would be inside the MGAs / DGAs and *46.7* percent of which would be outside.

It should be noted that the estimates for potential lots assume one dwelling unit per lot, and do not account for the potential for multi-family, age-restricted, or other similar higher-density development allowed under zoning regulations. Nor do the estimates of potential lots reflect the water and sewer capacity constraints that exist within the PFAs or MGAs / DGAs. The adoption of TIERs could also have an impact on the total numbers of potential lots.

Table 23 – Potential Developable Residential Lots Inside vs. Outside PFAs & MGAs / DGAs 2019								
PFA MGA / DGA								
	Potential Lots as % of County Potential Lots as % of County							
Area	of 12/31/19	of 12/31/19	Total					
Total Inside	10,462	41.5	12,069	47.8				
Total Outside	14,764	13,157	52.2					
Total	25,226	100.0	25,226	100.0				

Source: Department of Land and Resource Management, Includes Rural Villages

Table 24 – Existing and Potential Developable Residential Lots by Priority Funding Areas & Designated Growth Areas 2019									
ExistingPotentialTotalAreaUnitsLotsTotals% In / % Out									
Inside PFA	35,579	10,462	46,041	41.1					
Outside PFA	29,309	14,764	44,073	48.9					
Total	64,888	25,226	90,114	100.0					
Inside MGA / DGA	35,995	12,069	48,064	53.3					
Outside MGA / DGA	28,893	13,157	42,050	46.7					
Total	<i>64,888</i>	25,226	90,114	100.0					

Source: Department of Land and Resource Management, Includes Rural Villages

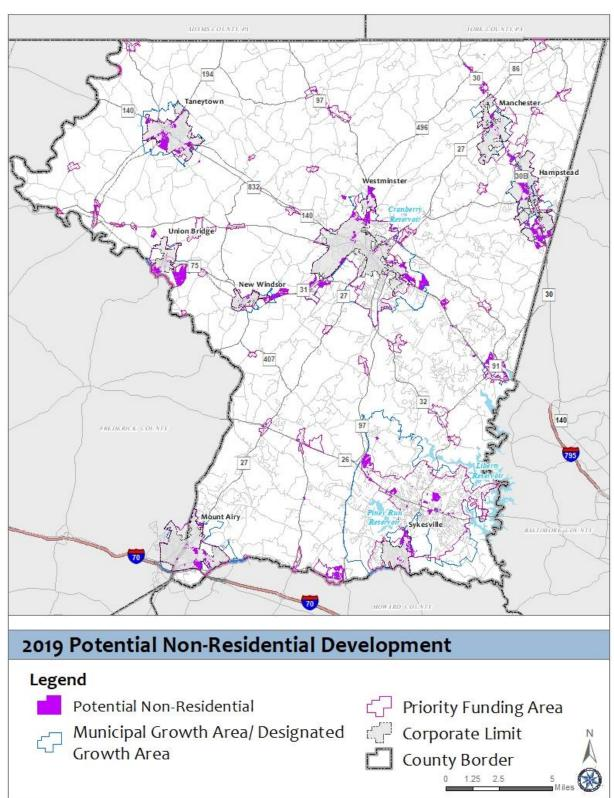
Potential non-residential development is based on adopted zoning categories that fall into the categories of commercial/business, industrial, and employment campus. The data in Table 25 show the potential developable non-residential acreage within each PFA and MGA / DGA. Table 26 shows the percentage distribution for potential developable non-residential acreage inside and outside PFAs and MGAs / DGAs. All acreages are an estimate of what is potentially buildable. The estimate of potential developable non-residential acreage does not reflect the water and sewer capacity constraints that exist within the PFAs or MGA / DGAs. Map 15 on Page 43 indicates the location of potential non-residential development.

Table 25 – Potential Developable Non-Residential AcreageBy Priority Funding Areas & Municipal Growth Areas/Designated Growth Areas2019						
Area	PFA	MGA / DGA				
Finksburg	170	188				
Freedom	363	382				
Sykesville	94	206				
Hampstead	423	285				
Manchester	55	55				
Mount Airy	184	183				
New Windsor	138	138				
Taneytown	324	331				
Union Bridge	264	264				
Westminster	596	737				
Rural Villages	176	N/A				
Other PFAs	213	N/A				
Total Inside	3,000	2,769				
Total Outside	426	657				
Total	3,426	3,426				

Source: Department of Land and Resource Management

Table 26 – Existing and Potential Developable Non-Residential Acreage by Priority Funding Areas & Municipal Growth Areas/ Designated Growth Areas 2019									
Area Existing Acreage Potential Acreage Totals Total % In / % Out									
Inside PFA	4,067	3,000	7,067	84.0					
Outside PFA	920	426	1,346	16.0					
Total	<i>4,987</i>	3,426	<i>8,413</i>	100.0					
Inside MGA/DGA	3,828	2,769	6,597	78.0					
Outside MGA/DGA	1,159	657	1,816	22.0					
Total	<i>4,987</i>	3,426	<i>8,413</i>	100.0					

Source: Department of Land and Resource Management



Map 15: Buildable Land Inventory (Non-Residential)

Locally Funded Agricultural Land Preservation

Agricultural Land Preservation

Agricultural Land Preservation Program

Total agricultural land preserved in Carroll County in 2019 was 1,561 acres (Table 27). Total funding for easement acquisition in Fiscal Year 2019, as seen in Table 28, was \$6,528,149, of which 73% percent were County funds. Other sources of funding for County easements may come from Maryland Agricultural Land Preservation Foundation (MALPF) and the Rural Legacy Program, which are state easements programs.

Carroll County has been actively working to preserve agricultural land since the Maryland Agricultural Land Preservation Foundation (MALPF) program first began purchasing easements in 1979. As of June 2019, a total of 74,419 acres were permanently preserved in Carroll County by a recorded deed of easement. While the vast majority of preserved land put under easement in the County is through MALPF, other state and County land preservation programs also contribute. The County easement program and the state's Rural Legacy Program both acquire easements through purchase. MET and CCLT accept donated easements that in turn may provide potential property and income tax credits and/or deductions for the donors. Map 16 on Page 45 shows the location of newly acquired easements in Fiscal Year 2019 (which are identified by number), as well as previously existing easements.

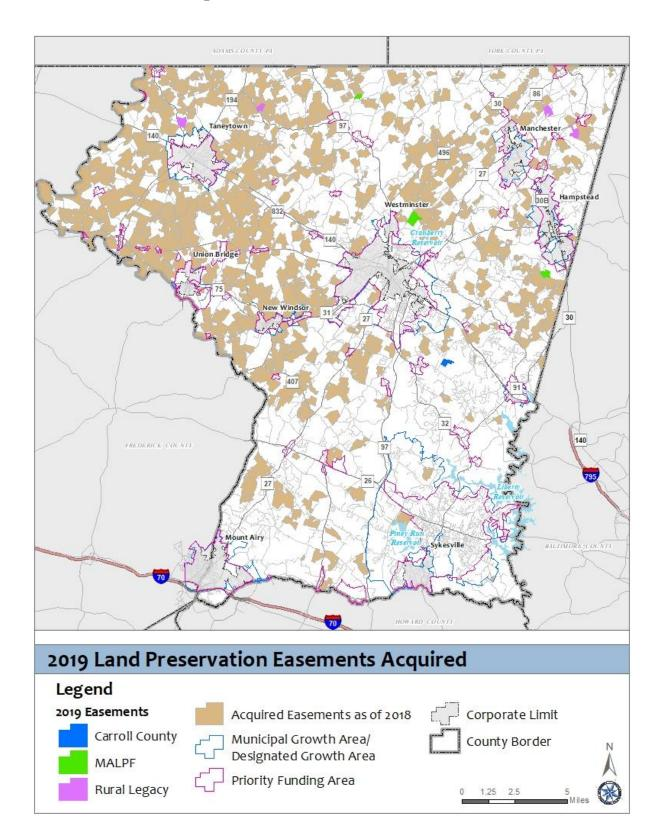
Table 27 – Easement Acquisition 2019										
	MA	LPF	Rural	Legacy	Carroll Ease	County ment	Land Ease		To (All Pro	
Year	Farms	Acres	Farms	Acres	Farms	Acres	Farms	Acres	Farms	Acres
2019	1	123	3	262	12	1,176	0	0	16	1,561

Source: Carroll County Agricultural Land Preservation Program

Table 28 – Local Funding for Agricultural Land Preservation Carroll County Agricultural Land Preservation Program			
Fiscal Year 2019			
County Funding	State Funding	Total FY 2019 Funding	
\$4, 747,850	\$1,780,299	\$6,528,149	

Source: Carroll County Agricultural Land Preservation Program *Approximate State Funding

Locally Funded Agricultural Land Preservation



Map 16: Land Preservation Easements

Locally Funded Agricultural Land Preservation

Non-Agricultural Conservation Easements

Table 29 shows the types and total number of conservation easements and associated acreage that were not related to agricultural land preservation.

Table 29 – Non-Agricultural Conservation Easements 2019			
Type of Easement	# of Easements	Acres	
Floodplain	5	36.02	
Forest Conservation	33	102.22	
Water Resource	6	25.15	
Total	44	163.39	

Source: Bureau of Resource Management

Floodplain Easements

During the plan approval stage for a development, the developer commits to providing a Floodplain Easement, where applicable, in order to meet the requirements of the Carroll County Floodplain Management Ordinance passed in April 2004.

Forest Conservation Easements

During the plan approval stage for a development, the developer commits to providing a Forest Conservation Easement, where applicable, in order to meet the requirements of the Carroll County Forest Conservation Ordinance passed in December 1992.

Water Resource Easements

When land is developed, one of Carroll County's requirements for approval is a permanent Water Resource Protection Easement along any stream(s). This requirement is found in the Carroll County Water Resource Management Chapter 154 of the County Code adopted in 2004.

Local Land Use Goal

State Land Use Goal

Statewide Land Use Goal: Land Use Article (2009)

The "Smart, Green, and Growing – Annual Report – Smart Growth Goals, Measures, and Indicators and Implementation of Planning Visions" legislation (SB 276/HB 295) established a statewide land use goal "to increase the current percentage of growth located within the priority funding areas and to decrease the percentage of growth located outside the priority funding areas."

HB 1257 (2012)

This legislation required additional information to be included in a local jurisdiction's Annual Reporting, most notably:

- Requiring the annual report to state whether changes in development patterns are consistent with specified *approved* plans;
- Ensures consistency between a jurisdiction's comprehensive plan and implementation mechanisms;
- Require a jurisdiction's comprehensive plan to include all required plan elements as of each tenyear comprehensive plan review.

Local Land Use Goal

Local Land Use Goal: Requirement & Purpose


Local jurisdictions are now required to develop a goal toward achieving the statewide goal. Progress toward achieving the local land use goal is to be described in an annual report that also tracks changes in development patterns and policies and reports on five smart growth measures and indicators.

Local land use goals are to be established and reported to the Maryland Department of Planning in the County's annual report. The state intends for the goals to be used to set policy as it is related to the location, timing, and funding for growth, infrastructure, land preservation, and resource protection. Therefore, it should be incorporated in a jurisdiction's comprehensive plan. The annual reports are intended to measure progress towards achieving the goal on a yearly basis. Each time the County Master Plan is reviewed, the progress indicated in the annual reports can be used to make adjustments to the goal and/or the mechanisms put in place to achieve it.

Local Land Use Goal

2014 Carroll County Master Plan

The most recently Adopted Master Plan's primarily land use vision is accomplished via the following strategy: "...*facilitate development in appropriate areas, including the designated growth areas, thereby protecting and conserving agricultural and environmental resource areas, preserving open space, and providing public facilities and services efficiently and cost-effectively.*" As the result of land uses and zoning policies working in concert with this strategy, the County has recently seen 50 to 60 percent of new residential development inside the County's DGA since 2016. The Planning Department anticipates that these trends will continue in the County as development has remained stagnant after 2016.



Appendices

Council Members: Marlene Duff Deborah Painter Joseph Renehan Wayne H. Thomas David Unglesbee

Christopher M. Nevin Mayor



Tammi Ledley Town Manager 1034 S. Carroll Street Hampstead, MD 21074 410-239-7408 Tel 410-239-6143 Fax Hampstead@carr.org www.hampsteadmd.gov

October 1, 2020

Mr. David Dahlstrom Maryland Department of Planning 301 West Preston Street, Suite 1101 Baltimore, Maryland 21201

RE: Carroll County 2019 Annual Report

Dear Mr. Dahlstrom:

Pursuant to the requirements of the Land Use Article § 1-207 of the Annotated Code of Maryland, the Town of Hampstead Planning and Zoning Commission has approved the Carroll County 2019 Annual Report on October 23, 2020, as presented by the Carroll County Planning and Zoning Commission. Data related to development measures and indicators, as required in the Land Use Article § 1-208, are also included in the document.

We participated in the development of this report and provided the incorporated Town data that accurately reflect planning and development activities within our jurisdiction. This jointly developed report incorporates the required summary of activities and highlights for the Carroll County Planning and Zoning Commission, as well as for the Planning Commissions of the County's eight participating municipalities into one unified document.

If you have any questions concerning the report or its contents, please contact the Carroll County Department of Planning at (410) 386-2145.

Sincerely, Ing Kota

Jim Roark Assistant Zoning Administrator

cc: Lynda D. Eisenberg, Director, Carroll County Department of Planning Cody Spaid, Comprehensive Planner, Carroll County Department of Planning



TOWN OF MANCHESTER (410) 239-3200 FAX (410) 239-6430 RYAN M. WARNER, MAYOR

September 15, 2020

Mr. Dave Dahlstrom Maryland Department of Planning 301 West Preston St Suite 1101 Baltimore, MD 21201

RE: Carroll County 2019 Annual Report

Dear Mr. Dahlstrom:

Pursuant to the requirements of the Land Use Article § 1-207 of the Annotated Code of Maryland, the Town of Manchester Planning Commission has approved the Carroll County 2019 Annual Report on September 15, 2020 as presented by the Carroll County Planning & Zoning Commission. Data related to development measures and indicators, as required in the Land Use Article § 1-208, are also included in the document.

We participated in the development of this report and provided the incorporated data that accurately reflects planning and development activities within our jurisdiction. This jointly developed report incorporates the required summary of activities and highlights for the Carroll County Planning & Zoning Commission, as wells as for Planning Commissions of the County's eight participating municipalities into one unified document.

If you have any questions concerning the report or its contents, please contact the Carroll County Department of Planning at (410) 386-5145.

Sincerely, uucont and 4

Alexander J. Perricone, Chairperson Planning & Zoning Commission

cc: file

3337 VICTORY STREET P.O. BOX 830 MANCHESTER, MARYLAND 21102

PATRICK T. ROCKINBERG Mayor

> LARRY G. HUSHOUR Council President



Council Members

JASON M. POIRIER Secretary

PAMELA M. REED KARL L. MUNDER PATTY R. WASHABAUGH

September 30, 2020

Mr. Dave Dahlstrom Maryland Department of Planning 301 West Preston St Suite 1101 Baltimore, MD 21201

RE: Carroll County 2019 Annual Report

Dear Mr. Dahlstrom:

Pursuant to the requirements of the Land Use Article § 1-207 of the Annotated Code of Maryland, the Town of Mount Airy Planning Commission has approved the Carroll County 2019 *Annual Report* on February 24, 2020 as presented by the Carroll County Planning & Zoning Commission. Data related to development measures and indicators, as required in the Land Use Article § 1-208, are also included in the document.

We participated in the development of this report and provided the incorporated data that accurately reflects planning and development activities within our jurisdiction. This jointly developed report incorporates the required summary of activities and highlights for the Carroll County Planning & Zoning Commission, as well as for Planning Commissions of the County's eight participating municipalities into one unified document.

If you have any questions concerning the report or its contents, please contact the Carroll County Department of Planning at (410) 386-2145.

Sincerely,

Roxanne Hemphill, Chairwoman Town of Mount Airy Planning Commission

cc: file

P.O. Box 50, Mount Airy, MD 21771 301-829-1424 * 301-831-5768 * 410-795-6012 * FAX 301-829-1259 E-Mail: <u>Town@Mountairymd.org</u> Web Page - www.mountairymd.org



NEAL C. ROOP, MAYOR NRoop@NewWindsorMD.org Phone: 410-635-6575 Fax: 410-635-2995

211 High Street, P.O. Box 609 New Windsor, MD 21776 info@NewWindsorMD.org

TOWN OF NEW WINDSOR

October 19, 2020

Mr. Dave Dahlstrom Maryland Department of Planning 301 West Preston St Suite 1101 Baltimore, MD 21201

RE: Carroll County 2019 Annual Report

Dear Mr. Dahlstrom:

Pursuant to the requirements of the Land Use Article § 1-207 of the Annotated Code of Maryland, the Town of New Windsor Planning Commission has approved the Carroll County 2019 Annual Report on October 19, 2020 as presented by the Carroll County Planning & Zoning Commission. Data related to development measures and indicators, as required in the Land Use Article § 1-208, are also included in the document.

We participated in the development of this report and provided the incorporated data that accurately reflects planning and development activities within our jurisdiction. This jointly developed report incorporates the required summary of activities and highlights for the Carroll County Planning & Zoning Commission, as wells as for Planning Commissions of the County's eight participating municipalities into one unified document.

If you have any questions concerning the report or its contents, please contact the Carroll County Department of Planning at (410) 386-5145.

Sincerely,

Mark J. Schultz, Chairman, Town of New Windsor Planning Commission

cc: file



Town of Sykesville

7547 Main Street, Sykesville, MD 21784 p: 410.795.8959 f: 410.795.3818 townofsykesville.org Town House

Ian Shaw, Mayor Joe Cosentini, Town Manager Craig Weaver, Town Treasurer Kerry G. Chaney, Town Clerk

September 9, 2020

Mr. Dave Dahlstrom Maryland Department of Planning 301 West Preston St Suite 1101 Baltimore, MD 21201

RE: Carroll County 2019 Annual Report

Dear Mr. Dahlstrom:

Pursuant to the requirements of the Land Use Article § 1-207 of the Annotated Code of Maryland, the Town of Sykesville Planning Commission has approved the Carroll County 2019 Annual Report on September 8, 2020 as presented by the Carroll County Planning & Zoning Commission. Data related to development measures and indicators, as required in the Land Use Article § 1-208, are also included in the document.

We participated in the development of this report and provided the incorporated data that accurately reflects planning and development activities within our jurisdiction. This jointly developed report incorporates the required summary of activities and highlights for the Carroll County Planning & Zoning Commission, as well as for Planning Commissions of the County's eight participating municipalities into one unified document.

If you have any questions concerning the report or its contents, please contact the Carroll County Department of Planning at (410) 386-5145.

Sincerely,

Steve Enslow Planning Commission Chair

MAYOR AND CITY COUNCIL

BRADLEY J. WANTZ MAYOR

DIANE A. FOSTER MAYOR PRO TEM

BARRI R. AVALLONE TREASURER

CLARA KALMAN CLERK



October 7, 2020

COUNCIL MEMBERS

JOSEPH A. VIGLIOTTI JUDITH K. FULLER DANIEL M. HAINES DARRYL G. HALE

Mr. David Dahlstrom Maryland Department of Planning 301 West Preston Street, Suite 1101 Baltimore, Maryland 21201

RE: Carroll County 2019 Annual Report

Dear Mr. Dahlstrom:

Pursuant to the requirements of the Land Use Article § 1-207 of the Annotated Code of Maryland, the City of Taneytown Planning Commission has approved the Carroll County 2019 Annual Report on August 31, 2020 as applicable to the City of Taneytown.

We participated in the development of this report and provided the incorporated data that accurately reflects planning and development activities within our jurisdiction. This jointly developed report incorporates the required summary of activities and highlights for the Carroll County Planning and Zoning Commission, as well as for the Planning Commissions of the County's eight participating municipalities into one unified document.

If you have any questions concerning the report or its contents, please contact Cody Spaid, Comprehensive Planner, Carroll County Department of Planning at (410) 386-5145.

Sincerely,

Cameo (E

James Parker Chairman Taneytown Planning Commission

cc: Taneytown Planning and Zoning Office

17 E. BALTIMORE STREET • TANEYTOWN, MARYLAND 21787 (410) 751-1100 • Fax (410) 751-1608 website: www.taneytown.org

r

THE TOWN OF UNION BRIDGE

104 WEST LOCUST STREET UNION BRIDGE, MD 21791-0350

PHONE 410-775-2711 Fax 410-775-1095 UNIONBR@CARR.ORG



PERRY L. JONES, JR. MAYOR

MEMBERS OF COUNCIL DONALD D. WILSON, PRESIDENT LAURA CONAWAY L. ELLEN CUTSAIL AMY K. KALIN EDGAR WENTZ

September 17, 2020

Mr. David Dahlstrom Maryland Department of Planning 301 West Preston Street, Suite 1101 Baltimore, Maryland 21201

Re: Carroll County 2019 Planning Annual Report

Dear Mr. Dahlstrom:

Pursuant to the requirements of the Land Use Article § 1-207 of the Annotated Code of Maryland, The Town of Union Bridge Planning Commission approved the portions of the Carroll County 2019 Planning Annual Report relating to The Town of Union Bridge on September 17, 2020 as presented by the Carroll County Planning and Zoning Commission. Data related to development measures and indicators, as required in the Land Use Article § 1-208, are also included in the document and were computed and prepared exclusively by Carroll County. Fewer than fifty (50) building permits for new residential units have been issued in Union Bridge over the past twenty (20) years.

We participated in the development of this report by providing the incorporated town data that accurately reflects planning and development activities within our jurisdiction. The overall report incorporates the required summary of activities and highlights for the Carroll County Planning and Zoning Commission, as well as for the Planning Commissions of the County's eight participating municipalities into one unified document.

If you have any questions concerning the overall report or its contents, please contact Hannah Weber, Comprehensive Planner, Carroll County Department of Planning at (410) 386-5145. If you have any questions concerning the Union Bridge data in the report, please contact Dawn Metcalf, Clerk-Treasurer at (410) 775-2711.

Sincerely,

Thomas Long, Chairman The Town of Union Bridge Planning and Zoning Commission

cc: Hannah Weber, Comprehensive Planner Perry L. Jones, Jr., Mayor

> The Town of Union Bridge 104 West Locust Street Union Bridge, MD 21791 Phone: 410-775-2711 Fax: 410-775-1095 e-mail: <u>unionbr@carr.org</u>



CITY OF WESTMINSTER, MARYLAND

www.westminstermd.gov

Community Planning and Development 56 West Main Street, Suite 1 Westminster, Maryland 21157 planning@westgov.com

October 8, 2020

Mr. Dave Dahlstrom Maryland Department of Planning 301 West Preston Street, Suite 1101 Baltimore, MD 21201

RE: Carroll County 2019 Planning Annual Report

Dear Mr. Dahlstrom,

Pursuant to requirements in the Land Use Article Section 1-207 of the Annotated Code of Maryland, the Westminster Planning and Zoning Commission voted to endorse the Carroll County 2019 Planning Annual Report on October 8, 2020, as presented by Carroll County Department of Planning staff.

Reporting related to development measures and indicators, as required in the Land Use Article Section 1-208, are included in the document. The Westminster Planning and Zoning Commission also participated in preparing the document by providing Carroll County Planning Staff with data on the planning and zoning activities within the City of Westminster during the 2019 calendar year.

It's my understanding that this jointly submitted annual report incorporates required planning indicators not only for the City of Westminster but those required of Carroll County's Planning and Zoning Commission and the seven other participating municipalities within Carroll County.

We trust you will agree this submittal satisfies the City of Westminster's obligations under State law and will be helpful to you. If you have any questions concerning the data or information in the report, which applies to the City of Westminster, please contact Mr. Andrew R. Gray at 410-751-5505 or agray@westgov.com.

Sincerely,

Ross W. Albers, Esq., Chair Westminster Planning and Zoning Commission

C.

Barbara Matthews, City Administrator Elissa Levan, City Attorney Mark A. Depo, Director of Community Planning and Development Andrew R. Gray, Comprehensive Planner Andrea Gerhard, Comprehensive Planner Cody Spaid, Comprehensive Planner, Carroll County Department of Planning Planning for Success in Carroll County

