

Transportation Master Plan Chapter 6

Planned Roadway Projects in Westminster Area

Planning and Zoning Commission March 21, 2023

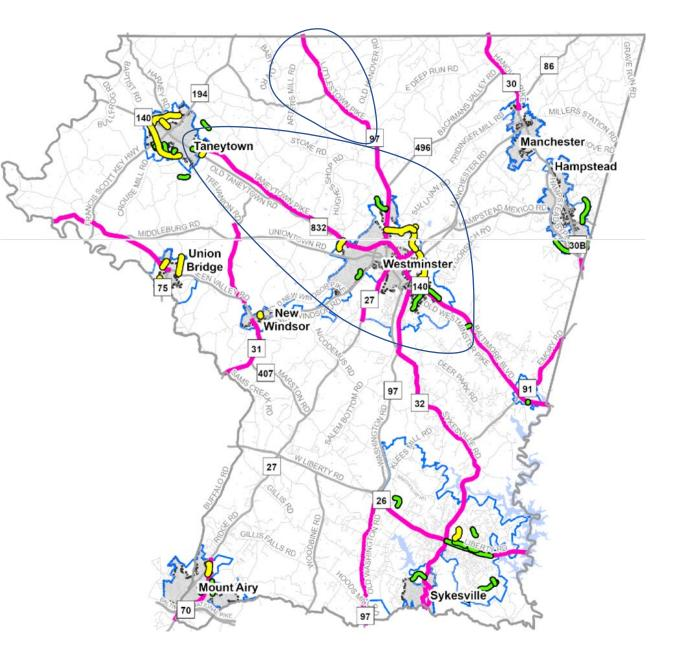


Profile of Westminster Area

- In the heart of the County, at the confluence of 5 major arterial roads
- Expected to experience nearly half of all countywide growth over the next twenty years
- Residents commute to jobs in the Westminster area and throughout the Baltimore and Washington regions
- Workers coming from throughout the region, notably Pennsylvania and Baltimore County
- Major intersections operate at LOS D or worse during at least one peak hour
- Travel speeds along MD 140 are lower during peak hours and slower speeds are typical through Westminster's historic downtown
- Recent road improvements include MD 97 intersection capacity improvements & geometric enhancements along MD 97 south of Airport Drive to Pleasant Valley Road (2019), and MD 482 roadway realignment of North Gorsuch Road at MD 482 (2018)

Roads Included

- 10 Maryland State Highway Project
- 5 Planned Major Streets (County and Municipal)
- 5 Planned Neighborhood Connections (County and Municipal)
- There were 6 roads removed from the Plan

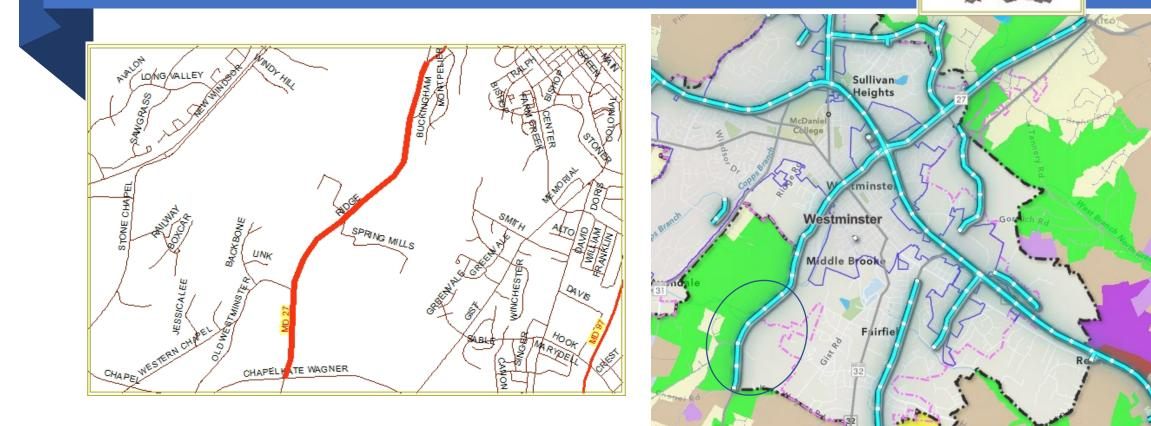


State Roadway Projects

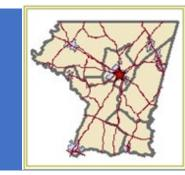
- Ten State Roadway Projects are included in this Plan in the Westminster area:
 - MD 27 (Kate Wagner Road to Bond Street)
 - MD 27 (Bond Street to MD 140)
 - MD 27 (Md 140 to 852G)
 - MD 97 (MD 32 to Old Westminster Pike)
 - MD 97 (MD 140 to Pleasant Valley Road)
 - MD 97 (Pleasant Valley Road to PA line)
 - MD 140 (West of MD 91 to Market Street)
 - MD 140 (Market Street to Sullivan Road)
 - MD 140 (Sullivan Road to Meadow Branch Road)
 - MD 140 (Meadow Branch Road to MD 832)
- These roads are included in the State's Highway Needs Inventory (HNI) last updated 2020

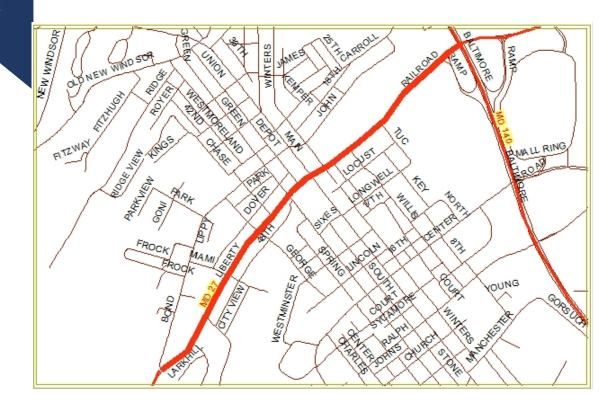
MD 27 (Ridge Road)

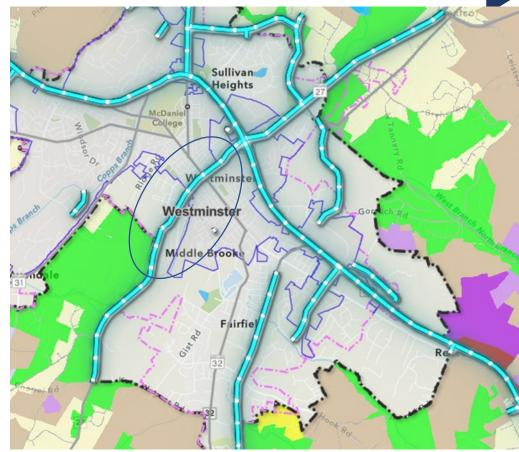
MD 27 reconstruction from Kate Wagner Road to Bond Street



MD 27 (Ridge Road) MD 27 reconstruction from Bond Street to MD 140

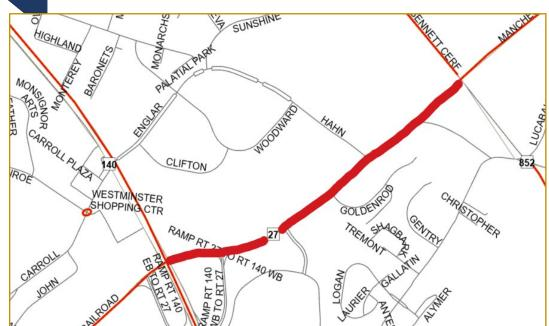


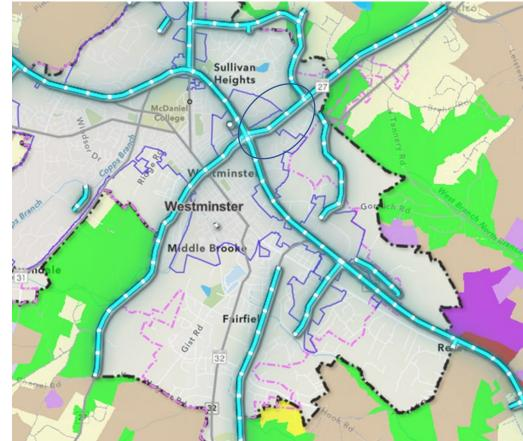




MD 27 (Ridge Road) MD 27 reconstruction from MD 140 to 852G

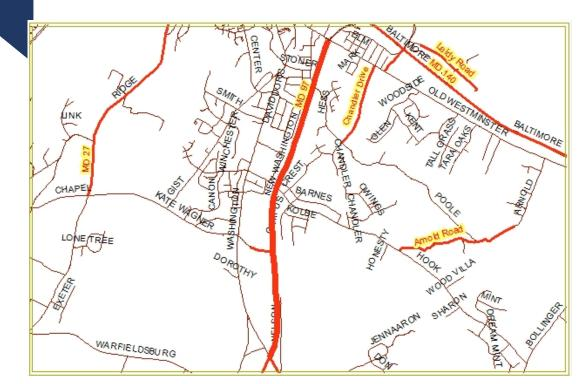


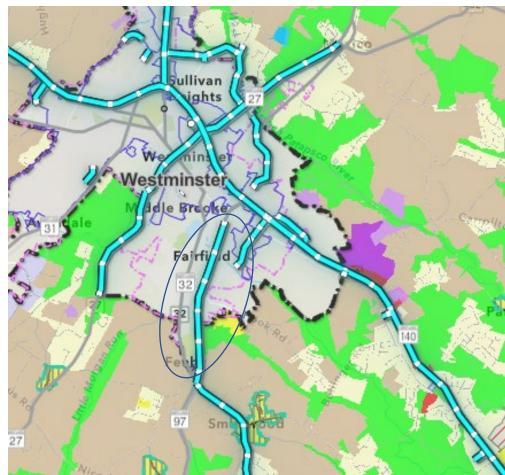




MD 97 (Littlestown Pike) MD 97 reconstruction from MD 32 to Old Westminster Pike

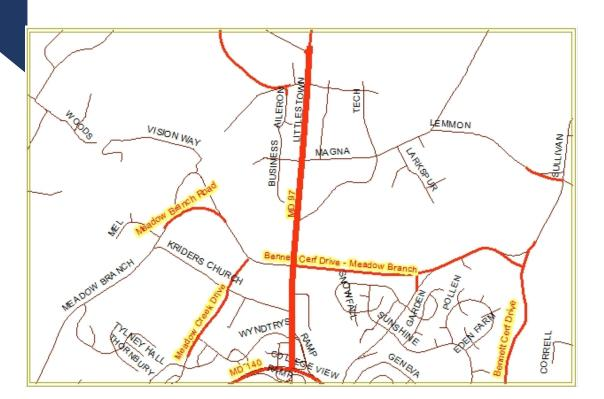


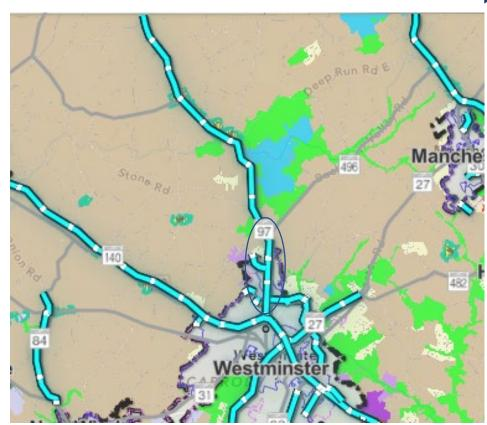




MD 97 (Littlestown Pike)

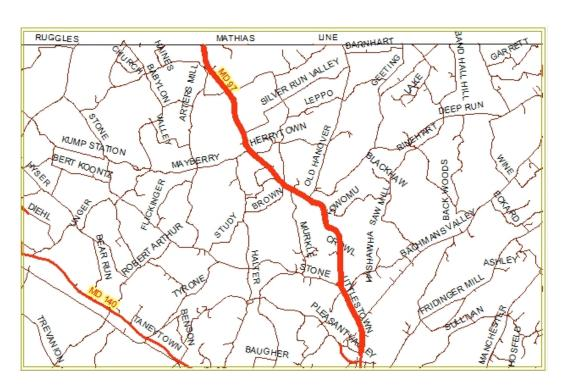
MD 97 capacity improvements from MD 140 to Pleasant Valley Road

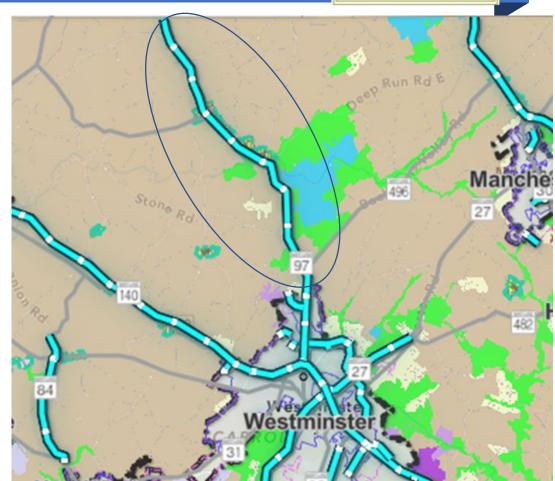




MD 97 (Littlestown Pike)

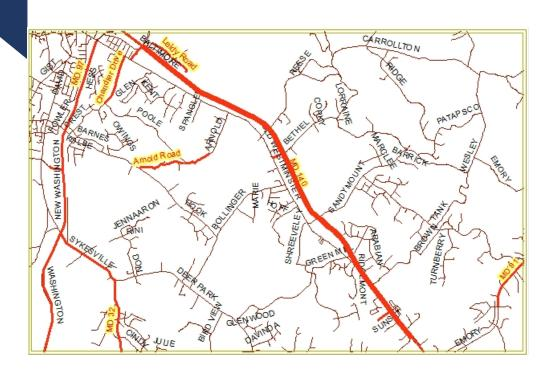
MD 97 reconstruction from Pleasant Valley Road to Pennsylvania Line

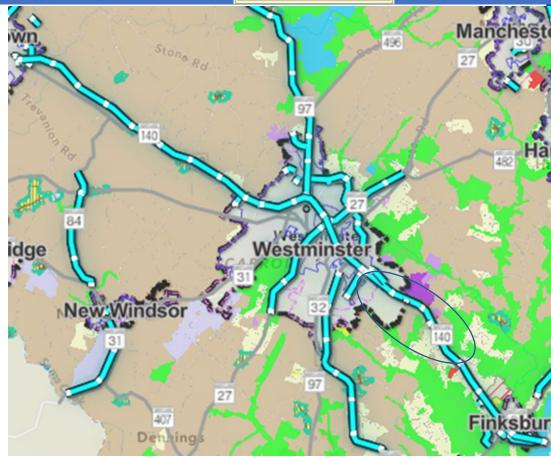


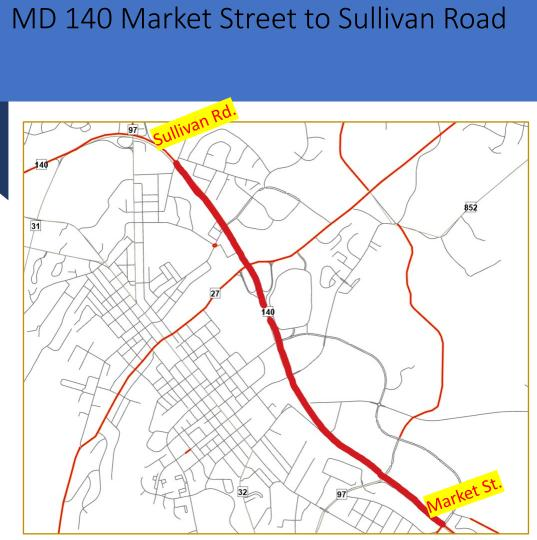


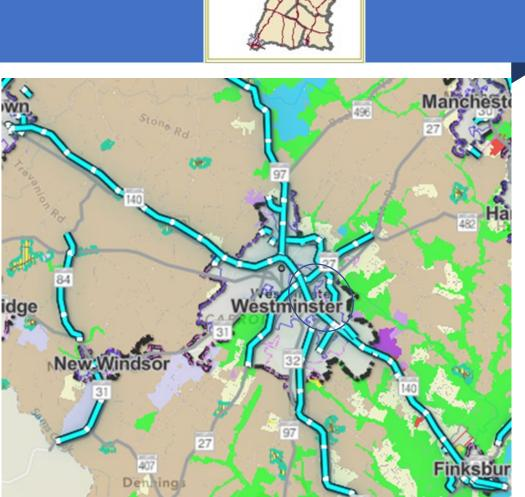
MD 140 (Baltimore Boulevard) MD 140 from west of MD 91 to Market Street







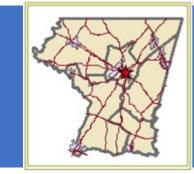


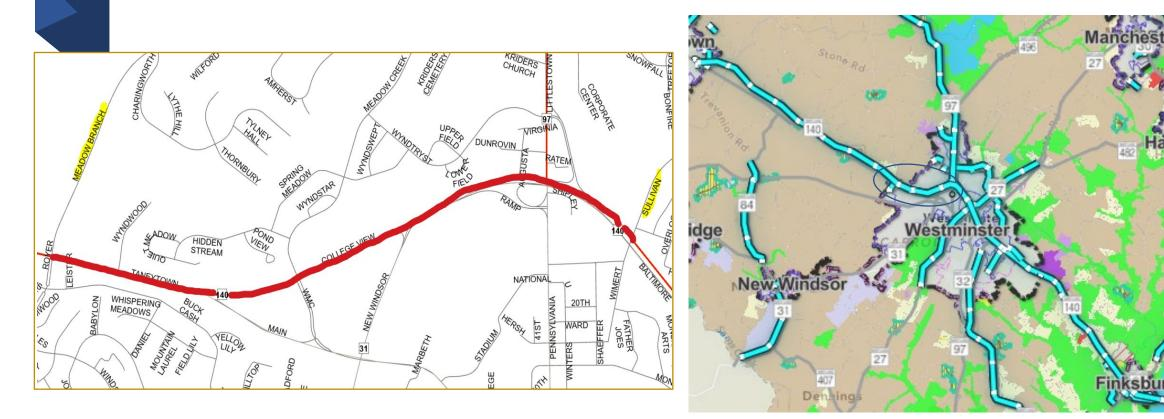




MD 140 (Baltimore Boulevard)

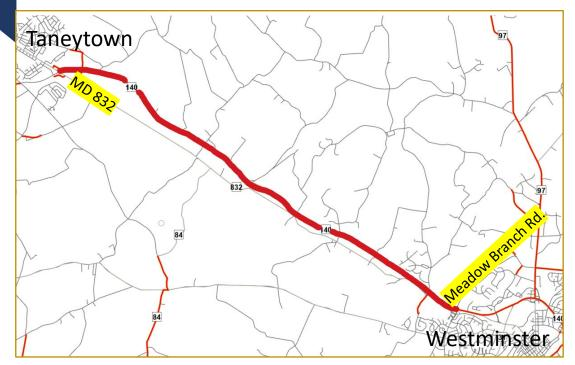
MD 140 (Baltimore Boulevard) MD 140 (Sullivan Road to Meadow Branch Road)

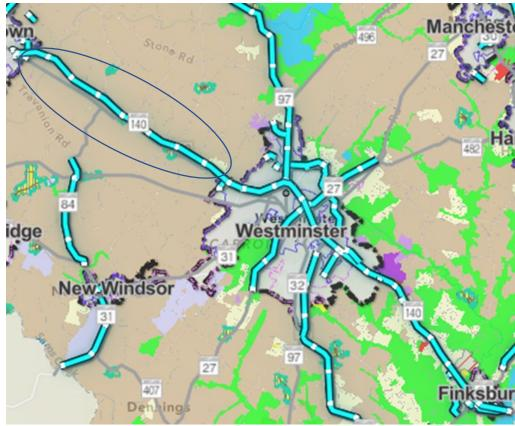




MD 140 (Baltimore Boulevard) MD 140 from Meadow Branch Road to MD 832 at Taneytown limits



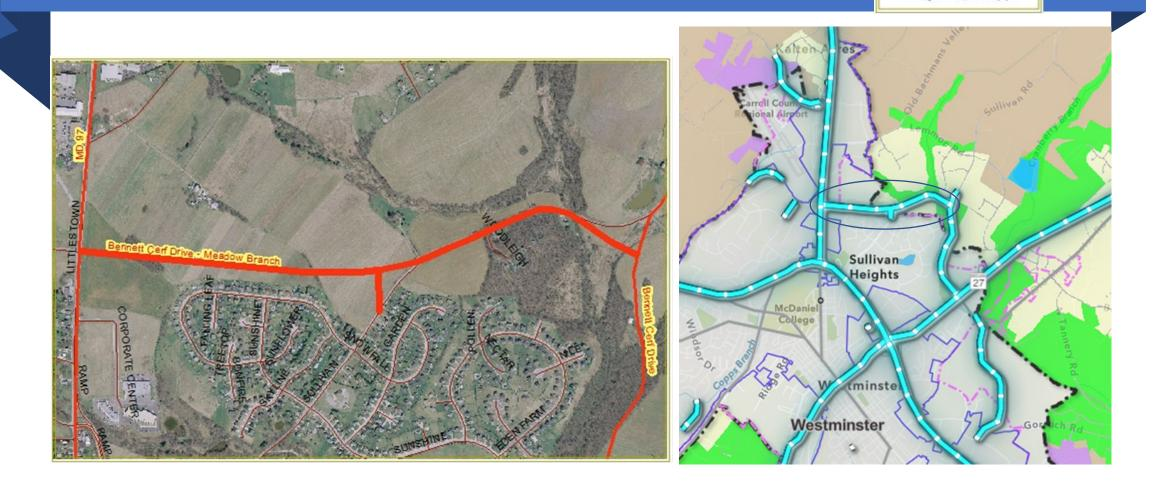




Planned Major Streets (PMS) & Planned Neighborhood Connections (PNC)

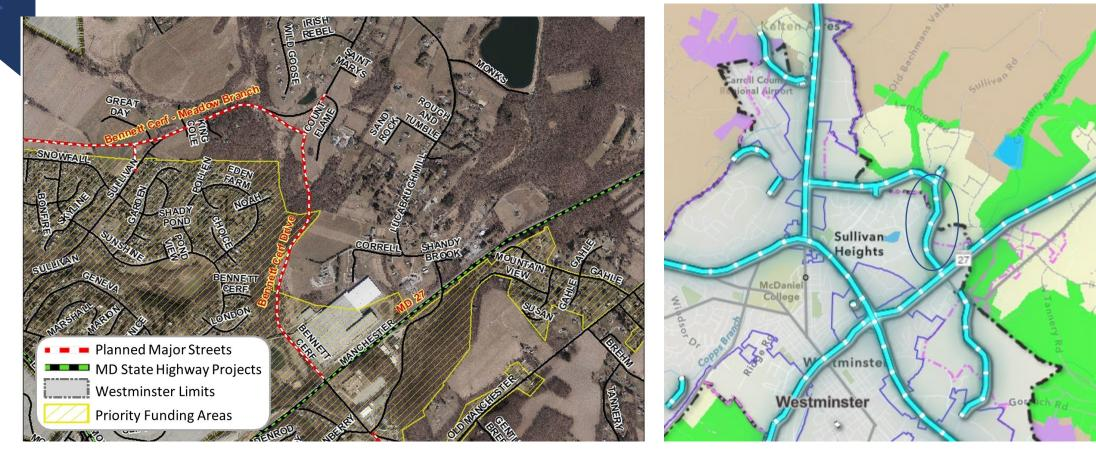
- 5 Planned Major Streets
- 5 Planned Neighborhood Connections
- Consistent with the County Master Plan and 2009 Westminster Comprehensive Plan

Bennett Cerf Drive – Meadow Branch Extension of Bennett Cerf Drive to MD 97



Bennett Cerf Drive Extended Extension of Bennett Cerf Drive to Sullivan Road



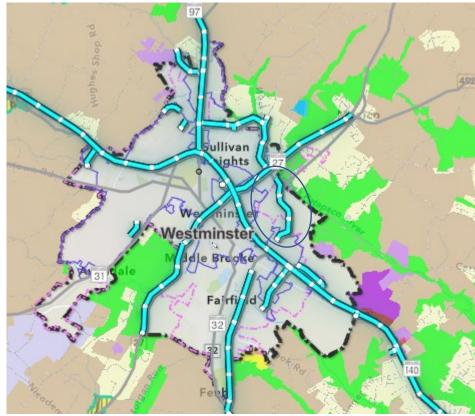


Malcolm Drive Extended

Extension of Malcolm Drive from Market Street to Old Manchester Rd

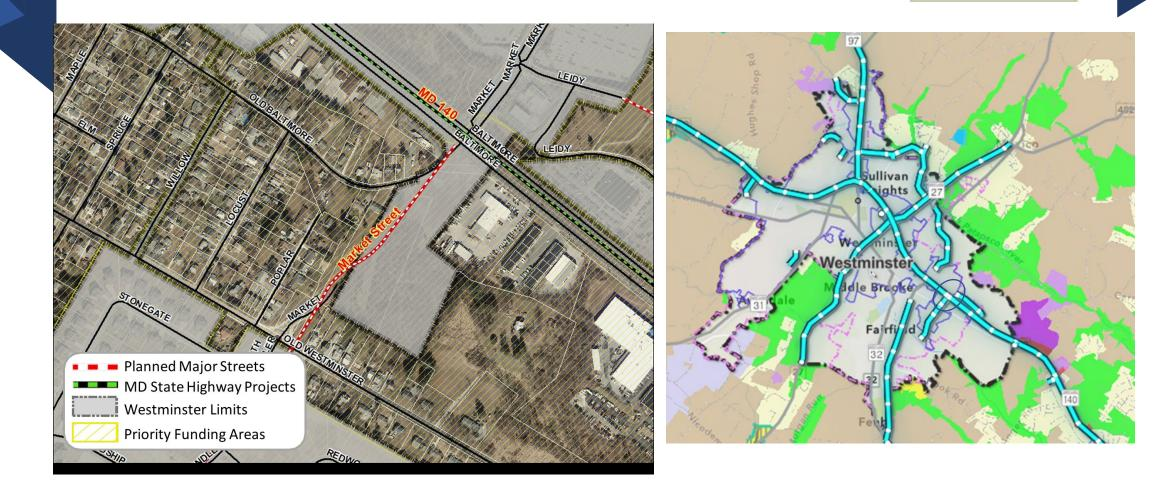




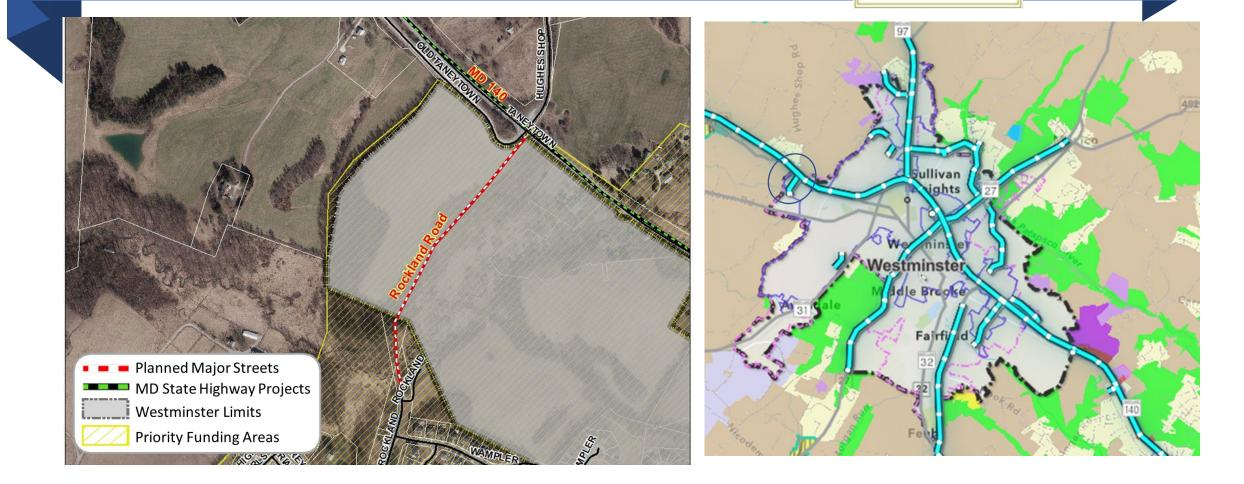


Market Street Extended

Extension of Market Street from MD 140 to Old Westminster Pike



Rockland Road Extended Extension of Rockland Road to MD 140 opposite Hughes Shc

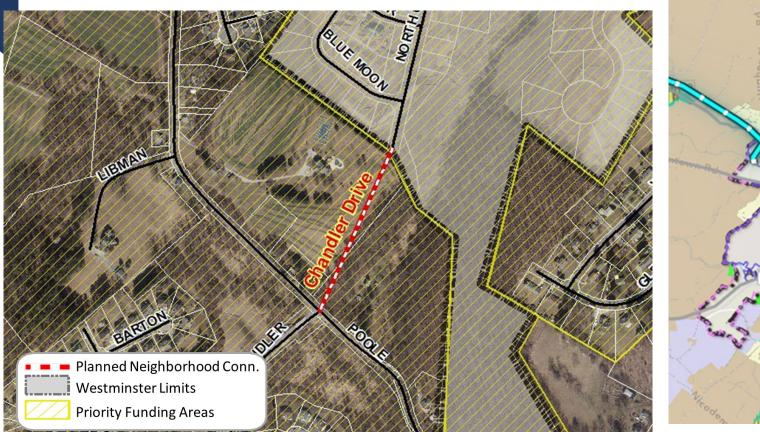


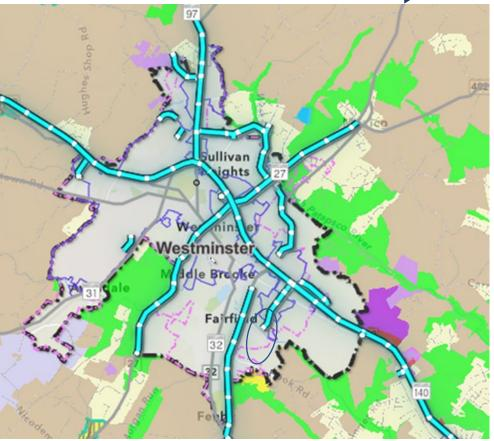
Aileron Court Extended





Chandler Drive Extended Extension of North Chandler Drive to Old Westminster Pike

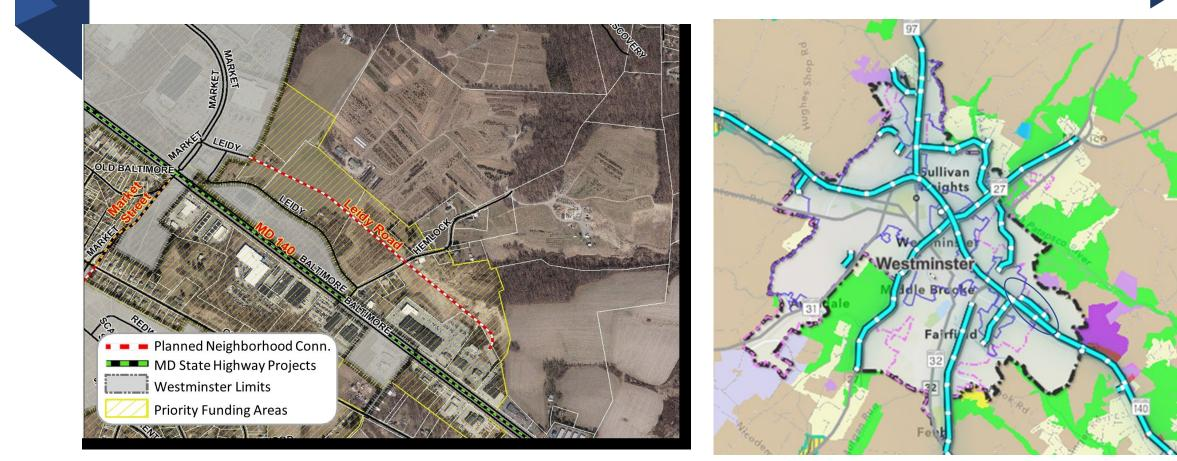




Crossbridge Drive Extended Extension of Crossbridge Drive to Tahoma Farm Road



Leidy Road Extended Realignment and extension of Leidy Road



Pleasant Valley Road Realignment Relocation of Pleasant Valley Road

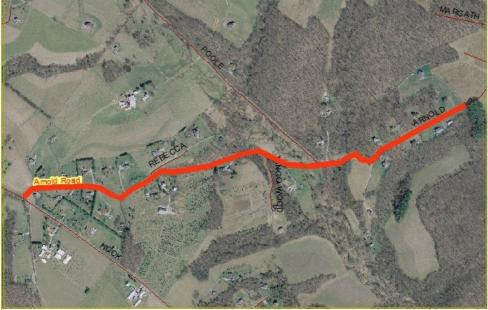


6 Planned Neighborhood Connections (PNC) Removed from Plan

• Completed:

- Arnold Road Realignment/Improvements
- Arthur Peck Drive
- Krider's Church Road Realignment
- No Longer Needed/Feasible:
 - Mall Ring Road Ramp
 - Meadow Branch Road Realignment
 - Ralph Road Extended

Completed Projects







No Longer Needed/Feasible





